

New York-New Jersey Trail Conference... maintaining over 1500 miles of foot trails


MARCH/APRIL 2002

Xtreme Problem in New Jersey?

The New York-New Jersey Trail Conference has joined the opposition to a proposal to turn state land in the Wanaque Watershed/Wyanokie Highlands in West Milford, NJ, into a major off-road center for users of all-terrain vehicles (ATVs) and other motorized, off-road riding machines. The site, formerly Jungle Habitat safari park, includes nearly 800 densely wood acres and a 3,000-car parking lot. It was purchased by New Jersey's Green Acres program in 1988 for \$1.4 million and is now managed by the state Division of Parks and Forestry. Residential and senior housing is nearby.

The motorized recreation proposal, called X-Treme Habitat, suggests 30 miles of trails for motorcycles, all-terrain vehicles, mountain bikes, and bicycle motocross. It would comprise the largest collection of off-road/ATV trails in New Jersey. The organization would lease the land from the state.

In an anti-project petition, opponents, who include environmental and outdoor organizations as well as local residents, note that such vehicles "would cause severe erosion along the 30-mile trail system, degrade the water quality (via gasoline spills and unburned fuel seepage into the groundwater) in a watershed region, put stress on an already stressed water supply, increase traffic, and disturb surrounding communities with the noise of



Hikers and off-road riders are increasingly at odds over public land use, as is evident in the tug-of-war over a proposed ATV center in NJ parkland and in this encounter on a TC-maintained trail on Schunemunk Mountain February 9. What is the best way for hikers to handle such trail encounters? Send your thoughts to the editor via the TC office or tw@nynjtc.org.

gunning engines."

The site is part of a continuous greenway that links Sterling Forest with Norvin Green State Forest. The recently created long-distance Highlands Trail, designated New Jersey's Millennium Trail, is immediately adjacent to the east side of the property.

Trail Conference Executive Director

Edward Goodell notes: "Contrary to comments that the site is in a highly degraded condition, our site visit proved that it is in an advanced successional state of reforestation." He says aerial photos indicate that 90 percent of the site was minimally disturbed during the Jungle Habitat incarnation, with most of that consisting of the parking lot. No structures are currently left standing, he says, and only cyclone fences, a few overgrown roadbeds, and the parking lots—"the larger of which has mature trees growing through the macadam"-remain. "In the 14 years since Jungle Habitat closed, previously cleared areas have returned to dense thickets of 30-40-foot tall forest trees. In the long view of protecting New Jersey's natural landscape, this parcel is well on its way to mature forest habitat."

The Trail Conference maintains two trails on the site. Trails Council chair Gary Haugland made this written assessment of the project's impact: "The proposal at full build-out will require the complete relocation of the footpaths on the property, as they will intersect with the numerous vehicular traffic routes and create unpleasant if not dangerous situations. The noise of the motorized vehicles—most of which use primitive and polluting engine technology—and, as the proposal emphasizes, the roar of the crowds at competitions, will be loud. Trail volunteers will

not want to work in such an environment and few hikers will find quiet there. In short, the property will not be a welcome addition to the hiking community."

As of press time, the Conference and its allies were emphasizing to state officials the risks such a site would pose to vital water resources and making the case that the proposed use violates the spirit and letter of the Green Acres legislation.

Trail Maintenance Skills Workshops

Saturday, April 27 • 9 AM to 4 PM Advance Sign-up Required

Learn or brush up your trail maintaining skills at the NY-NI Trail Conference's annual trail maintenance workshop series, scheduled for April 27. Select a class that is appropriate for your experience, from beginning to more advanced. We will start out with classroom lecture and discussion at a location near Schunemunk Mountain in Orange County, NY, and then move to Schunemunk for field demonstrations and practice. Classes are open to both members and nonmembers. Advance registration is required and class size is limited. Select a workshop, fill out the registration form on page 3, and send it to the TC office by April 19, along with a \$3 registration fee (\$4 for nonmembers). An information packet will be sent to all registrants in late April. Sign-up is first come, first served. Past workshops have been oversubscribed, so send in your registration

Workshops will be held rain or shine.

Maintenance 101

Acquire basic trail maintenance skills with this introductory workshop. Trail clipping, blazing, and the basic standards of trail maintenance will be covered; we'll also learn how to recognize problems and take care of them before they become major obstacles to hikers. If you are a new or a potential maintainer and have not yet taken a basic maintenance course, this one is highly recommended.

Construction and Restoration

Get ready to tackle bigger trail projects by learning how to construct water bars and other drainage structures, and understanding the basics of rock construction—

continued on page 3

New Map Set, Guide Books Now Available

GPS Technology Basis for 2002 North Jersey Map Set

The NY-NJ Trail Conference is pleased to announce publication of the 2002 edition of the North Jersey Trails map set. In this new, sixth edition, *all* of the existing and new trails have been replotted using Global Position System (GPS) technology. This ensures that the trails are generally

plotted to within approximately 30 feet. Besides the new accuracy of the trail locations, many park boundaries have been added and corrected. Viewpoints, parking areas, and shelters have all also been replotted and rechecked for accuracy. Highlights of the new map set

include the Highlands Trail, South Ridge Trail, and many trails in Sterling Forest.

Space precludes naming all those who assisted with this project, but Trail Conference GPS data coordinator John Jurasek thanks the many volunteers who helped with project by

hiking trails with the GPS units, field checking for accuracy, and helping out with other fact checking. As with all Trail Conference projects, dedicated volunteers made the new map set happen.

New Editions of Two Popular Guide Books

Also now available are brand-new editions of popular

guide books for those
walking and hiking in
the New York metropolitan area. Hiking
Long Island and Day
Walker each feature
walks for people of all
ages and hiking abilities.
Many hikes in each book
are accessible from public
transportation. Day Walker

introduces foot paths in New York and New Jersey that are within 60 miles of the George Washington Bridge. These are great "starter" guides as well as an excellent resource for metro residents looking for an array of footpaths to explore close to home

To order books and maps, see page 9.

Trail Walker

Volume XXIX, No. 2 March/April 2002

The TRAIL WALKER (ISSN 0749-1352) is published bi-monthly by the New York-New Jersey Trail Conference as a benefit of membership. Of membership dues, \$4 is allocated to a one-year subscription. Subscriptions are available to libraries only at \$15.00 a year. Periodical postage paid at New York, NY. Postmaster: Send address changes to the address below. Opinions expressed by authors do not necessarily represent the policy or position of the Conference. Contributions of typed manuscripts, photos, and drawings are welcome. Manuscripts may be edited for style and length. Send SASE for writers' guidelines Submission deadlines for the TRAIL WALKER are January 26 (Mar./Apr. Issue), March 25 (May/June issue), May 25 (July/Aug. Issue). July 26 (Sept./Oct. Issue), September 25 (Nov./ Dec. Issue), November 26 (Jan./Feb. Issue). Unsolicited contributions cannot be acknowledged unless accompanied by SASE. For information on advertising rates, please write

Copyright 2002 by:
New York-New Jersey Trail Conference, Inc.
156 Ramapo Valley Road
Mahwah, NJ 07430
201-512-9348
e-mail: info@nynjtc.org
ditorial e-mail: tw@nynjtc.org
World Wide Web: http://www.nynjtc.org/



NEW YORK - NEW JERSEY TRAIL CONFERENCE

Mission Statement

The New York-New Jersey Trail Conference, founded in 1920, is a federation of member clubs and individuals dedicated to providing recreational hiking opportunities in the region, and representing the interests and concerns of the hiking community. The Conference is a volunteer-directed public service organization committed to:

- Developing, building, and maintaining hiking trails.
- Protecting hiking trail lands through support and advocacy.
- Educating the public in the responsible use of trails and the natural environment.

Board of Directors

Jane Daniels Tom Humbach Daniel Chazin William Mishler President Vice President Secretary Treasurer

Directors
Paul Bell
Wanda Davenport
Brian Goodman
John Gunzler
Gary Haugland
Peter Heckler
Anne Osborn
Barry Mark
Art Lebofsky
Mary Smart
Malcolm Spector

Staff

Edward Goodell Executive Director
Larry Wheelock Trails Director
Mario Andolina Database Manager

Kathleen O'Gorman Administrative

Assistant Part-time

John Myers

Trail Lands Coordinator

Neil Woodworth NY Conservation Advocate

The New York-New Jersey Trail Conference is a volunteer, non-profit 501(c)(3) organization. It is a federation of 88 hiking and outdoor groups, and 10,000 individuals.

from the president's notepad...

Our Next Generation

Who will take care of the trails next when those of us now over fifty are gone? It is the youth of today, and we need to kindle their interest in hiking, the environment, and volunteering. The Trail Conference has several programs that work to nurture these interests in young generations. Our Outreach Program at Tiorati Circle in Harriman State Park, in which TC volunteers lead families on short hikes on the Appalachian Trail, is one. Another is a projects fund set up to honor the memory of Elizabeth Levers, a tireless worker for trails who firmly believed that youth should be involved.

Elizabeth was a no-nonsense woman who devoted her energies seven days a week to the Appalachian Trail after her retirement from an administrative post at Columbia University. She is known for her involvement in the early land acquisition planning for the AT in New York, as well as setting the standard for AT management for our region. Thanks to a generous gift from her relatives at Elizabeth's death in 1999, the Trail Conference is able to provide funds for youth trail projects

on lands open to the public. The money is meant to help start-up work and not to fund entire projects. compass settings, and also photographed the place from where each view photo was taken. Others can return in five years to

Youth group leaders need to realize that projects vary in location and type. What will work for one group—bridge-building by older teens—might not be appropriate for a younger group. Interest levels, skills, motivation, and attention span all factor into what works best. To help the group, a volunteer oversees the project, sometimes providing training, other times just being there.

The Appalachian Trail in Dutchess and Putnam Counties has benefited from youth efforts, as supervisor Ron Rosen always manages to find projects suitable for young people. One group built the tent pads at the Wiley Shelter, others have relocated a trail segment, and an Eagle Scout candidate directed troop members in building a new latrine. Bob Jonas in Norvin Green State Forest in New Jersey has overseen numerous scout projects involving trail restoration and relocation. I had the privilege of working with a Girl Scout Gold Award candidate as she photographed viewpoints in Putnam County, recorded the

compass settings, and also photographed the place from where each view photo was taken. Others can return in five years to see what changes have occurred and take another photograph. These examples are just a few possible ways that you can be involved.

Not all projects require funding, but some do. Trail registers, bog bridges, and kiosks all cost money, sometimes more than a single individual can afford for his or her project. Lack of funds for major trail projects should not deter young people or their leaders, as the Trail Conference has the means of providing some of the funds, thanks to the Levers Fund.

If you are working with youth, are a young person with a trail project, or know of someone who qualifies, go to www.nynjtc.org/grants.html and look for the Levers Memorial Grant. The form was deliberately kept simple and there is a sample of an application. You can also call the Trail Conference office at 201-512-9348 for information and an application.

—Jane Daniels

President, Board of Directors

$L \cdot E \cdot T \cdot T \cdot E \cdot R \cdot S$

Flags on Trails: Pro & Con

Re "Flags on Trails" discussion (see January/February *Trail Walker*, page 4): I agree with Larry Wheelock. Technically speaking, a piece of cloth or plastic left on or near a trail is garbage. Just because it is printed in red, white, and blue with 13 stripes and 50 stars does not make it exempt from Leave No Trace ethics. I removed two flags from the trail I maintain at the Delaware Water Gap. I also removed flag stickers from trails in New Hampshire.

I'm glad to hear that this issue is being brought up. A durable memorial is acceptable on a trail if it is approved by the governing body of the trail or natural area. A flag is inappropriate.

Ellen Cronan Sommerville, NJ

I feel that given the extraordinary circumstances of the attack on America, the placing of flags at viewpoints, especially those with views of the New York skyline, is entirely appropriate, although it might be a technical violation of Leave No Trace guidelines or park regulations. I feel it would also be appropriate to place flags on trails such as the Victory Trail or Revo-



lutionary Trails in Harriman, whose names have patriotic themes, but such flags should be limited to junctions with other trails. It would not be appropriate for many small flags to be placed by individual hikers.

I am concerned that if the flags are banned, there will be negative publicity, which will hurt the public's support of the Trail Conference.

At some time in the future, the flags could be replaced by a permanent memorial, perhaps at one of the viewpoints of the New York skyline.

> Rich Siegelman Landing, NJ

Don't get me wrong, I'm pro-America, but I agree with Larry Wheelock, "leave no trace." I'm 57 years old and have been hiking for 50 years. I hike for the serenity of the woods, the views, and of course the great exercise one gets. You can also get away from everyday problems (even if for only a few hours). Now, 'retired' from one job and working three nights a week at another, I get more opportunity to get out and enjoy the 'great outdoors.' Please leave it the way we have found it—Natural!

At first I thought the flags might be a fitting 'tribute' to what had happened in New York, Washington, and Pennsylvania on 9-11. But we DON'T need flags to remind us we are Americans—we already know that. These flags and other things that might appear in the woods or on mountaintops are NOT welcome, especially by this 'seasoned' hiker!

Art Rickey Jr. Newburgh, NY

Everyone is entitled to an opinion, but I do not agree with that of Larry Wheelock. Maybe we come from different places, but I cannot comprehend how he could be critical of what I think is a wonderful thing. When I saw the picture of the American flag flying from Anthony's Nose I felt a

continued on page 8



Volunteer Dan Chazin and Ed Goodell unload a shipment of the new Hiking Long Island guide book.

from the Executive Director

More Land Wins Lead to More Work

The Trail Conference began as a volunteer organization dedicated to conservation when in 1920 Major William Welch, an early general manager of the Palisades Interstate Park, asked metropolitan area hiking clubs to work with him to manage the overuse and abuse that the fledgling PIPC lands were then experiencing. Today, much has changed, but the Trail Conference's task is still the sameproviding the nation's most densely populated region with public access to a wilderness experience and, by doing so, helping to preserve the region's environmental integrity.

What was true in 1920 is even more true today. With ever more land coming into public ownership, land managers are spread even more thinly in their stewardship role. The support they get from volunteer organizations like the Trail Conference becomes more essential with every new celebrated acquisition of conservation lands.

And there has been a lot to celebrate in our region. Almost half of the open space ballots in New Jersey this past November were passed by very high margins even though most required a property tax increase. The New Jersey Green Acres Program, the driving force behind open space acquisitions in the state, celebrates its 40th anniversary this year with over 480,000 acres protected, more than 35 percent of that in the last four years. New Jersey

nature lovers everywhere need to continue to support this program so it can reach its goal of a million acres protected by the year 2010.

In New York, more than 300,000 acres have been preserved since 1995. And in his 2002 State of the State address, Governor Pataki also set a "goal of preserving over one million acres of open space over the next decade." To do this, the New York legislature and thr governor need to authorize the expenditures of dedicated Environmental Protection Fund dollars.

If land acquisition of this magnitude does occur in the next decade in New York and New Jersey, it will represent the last great acquisition effort on behalf of conservation in the region. As I've mentioned in this column before, the region is quickly being "built out" and within a decade or two, all land will either be developed or conserved. At that point, the great conservation question will shift from how do we acquire enough land to how do we take care of it adequately. The role of on-theground volunteers is a critical and essential part of the solution.

Enhancing Our Support

To meet that challenge, the Trail Conference is working on two strategies: strengthening its volunteer efforts and launching a science-based program of environmental monitoring and restoration. To help accomplish the first, the position of Volunteer Projects Director has been established; to help with the second, we are seeking funds to establish a Science Director position.

The first priority of the Volunteer Projects Director will be to assist the Trails Council and publication units in strengthening their volunteer efforts. For example, the Trail Conference needs to develop additional trail crew capacity so that it can respond to the many opportunities to build and maintain trails on new and acquired conservation lands. Additionally, the Volunteer Projects Director will help launch new volunteer programs on trail lands, such as monitoring occurences of rare endangered and threatened species as well as removing invasive species.

The main task of a Science Director will be to create science-based programs to monitor and protect the ecological health of the trail lands maintained by the Trail Conference. The Science Director would work with the Science Advisory Committee to integrate environmental considerations into Trail Conference stewardship and education programs. Our goal will be to develop a body of science to support efforts to influence environmental policy and decision-making. We are beginning several hands-on projects this spring, including natural heritage monitoring and hemlock woolly adelgid re-

As we look forward to these challenges, it is important to state unequivocally that the Trail Conference has been, and always will be, a volunteer organization. Not only does the magnitude of the work facing us require it, but volunteering for nature is one of the deepest and most meaningful ways of connecting with nature. Given that our mission is to enable the public to connect with nature, providing opportunities to volunteer one's time so that others can experience nature will remain a signature priority of the Trail Conference.

-Ed Goodell

MAINTENANCE WORKSHOPS continued from page 1

stairs, retaining walls, and stream crossings. This workshop is ideal for those who are on or would like to join a trail crew, or for individual maintainers facing drainage, water, and erosion issues on their

Trail Layout and Design

In the best of all worlds, trails are carefully laid out and designed to result in minimum impact to the environment while maximizing the pleasure and safety of the hike. This course will offer an introduction to the process of planning and designing a new trail or relocation. Topics will include: assessing trail lands management requirements, designing to reduce maintenance needs, maintaining an appropriate elevation grade, locating and evaluating points of interest, dealing with sites that are naturally or historically significant, and anticipating potential user impact and conflicts.

Science Workshops: June 15

Keep an eye out in our May/June Trail Walker for details about science workshops to be offered by our Science Advisory Committee. Topics will be AT natural heritage monitoring and woolly adelgid monitoring (see story on hemlocks, page 7).

REGISTRATION FORM

Trail Maintenance Workshop Saturday, April 27, 2002

Please check the session you want to

- ☐ Maintenance "101"
- ☐ Construction and Restoration
- ☐ Trail Layout & Design

☐ I am a Trail Conference Member and I enclose a check for \$3.00

☐ I am not a Trail Conference Member and I enclose a check for \$4.00.

NAME

ADDRESS

CITY/STATE/ZIE

Day Phone (

Eve. Phone (_

Do you currently maintain a trail?

□ No □ Yes

If ves, do vou work

☐ As an individual or

■ with a club?

Name of club, if applicable:

Name of trail you maintain:

☐ Check here if you have questions and would like someone to call you.

Return by April 19th with a check payable to: NY-NJ Trail Conference, Trail Maintenance Workshop, 156 Ramapo Valley Road, Mahwah, NJ 07430

ADVOCACY CONSERVATION

TC Negotiating for Gunk Acres

The Trail Conference has been very actively working toward its goal of creating a permanently protected corridor along the entire 35-mile length of the Shawangunk Ridge. John Myers, Conference trail lands coordinator, has contacted nearly all of the key landowners along the ridge and identified 30 willing sellers. So far he has obtained signed options for more than 600 acres, with 500 acres awaiting signatures. Active negotiations are still in progress for an additional 500 acres. The Conference also received approval by Orange County to purchase 11 tax sale parcels from them totaling 150 acres. Altogether, with 525 acres already under option by the Trust for Public Land, this totals over 2,200 acres of Shawangunk Ridge lands. Funding sources to hold these lands

until they can be transferred to New York State are being sought.

If readers know of anyone willing to assist in purchasing some of the key smaller individual tracts through shortterm loans, please contact Ed Goodell or John Myers through the Conference office.

The Conference is also working closely with Shawangunk Ridge Coalition partners on the casinos issue in Sullivan County, where a casino site has been proposed directly on top of the ridge off Route 17 at Wurtsboro. To address this and other economic growth issues, the coalition is sponsoring a meeting in April in Mamakating of officials from all 11 ridge towns to discuss "Smart Growth" approaches to development.

Keep up with news of the Shawangunk Ridge via www.shawangunkridge.org

Support Needed Now for Pataki **Environmental Proposals**

Hikers and others interested in open space issues may want to support two proposals made by Governor George Pataki in his January State of the State address. The first, with an immediate deadline, is to spend in the 2001/02 fiscal year \$125 million set aside for the Environmental Protection Fund but not yet appropriated. The governor proposes the spending be carried out by means of a "deficiency" budget appropriation that the legislature must approve by March 31, 2002.

Pataki has also proposed to budget \$125 million to the EPF in 2002/03. Given the state's budget problems, that's good news. The bad news is that some items previously charged to the General Fund continued on page 9



For the latest schedules, check www.nynjtc.org/volunteers/ trvolop.html#crew

For all trips bring work gloves, water, lunch, insect repellent. In some cases, tools are provided. Contact leaders in advance for meeting times and places. Volunteers must become members of the Conference to participate in these projects. A one-time "guest" participation is allowed, so bring your friends.

* WEST NEW JERSEY CREW

Leaders: David Day & Monica Resor: 732-937-9098,

westjerseycrew@trailstobuild.com or Larry Wheelock: 973-823-9999, wheelock@warwick.net

Pochuck Wrap-up

(Yes, the AT Pochuck relocation is opened, but it's not done! The goal is to get the trail ready for its Grand Opening on September 14.) April 20-21; May 4-5

The remaining work includes: extending the boardwalk at the Rt. 517 end out to Rt. 517 (approximately 200 feet); adding boardwalk over a low spot in the woods, contiguous to the last section completed in the fall (approximately 150 feet); installing edging and railings on the last sections completed last fall; and installing tiedowns on much of the boardwalk constructed last summer. In short, there's plenty to be done!

Meeting time is 9:00 am on all days. Please phone the leaders for the meeting place.

❖ EAST HUDSON CREW

Contact: Walt Daniels 914-245-1250 or wdaniels@bestweb.net Leaders needed. Contact Walt Daniels

The East Hudson Trail Crew has some exciting opportunities to build several new trails. In cooperation with the Hudson Highlands Land Trust, we will work on trails on private property easements in the southern Hudson Highlands. In cooperation with Scenic Hudson, we will work on a new trail up the front face of Mt. Beacon. In cooperation with the Town of Cortlandt and Scenic Hudson, we will work on a network of trails on the 350acre Hillpoint property. The exact order of work is undecided as there are ongoing trail design and ecological assessments that must be completed first.

Hudson Highlands

Saturday, April 13, vicinity of North Redoubt. Meet at 9 am at the Garrison Train Station, where we will pick up those arriving by train.

* WEST HUDSON CREW

The West Hudson crew will be doing erosion control and trail rehabilitation on various trails, and also starting on a new historical trail near Fort Clinton. If you would like to volunteer for any of our work projects please call the leader for information including time and place of meeting. Bring water, lunch and work gloves. We supply tools.

Leader contacts:

Crew Chief: Robert Marshall: 914-737-4792, email rfmarshall@webtv.net Brian Buchbinder: 718-218-7563, email brian@grandrenovation.com Chris Ezzo: 516-431-1148 Claudia Ganz: 212-633-1324, email Sunday, April 14; Sunday, April 28

clganz@earthlink.net

Monica Resor 732-937-9098, email adamant@trailstobuild.com

Special Project:

Doodletown Historical Walking Tour and Clean-up, Bear Mountain State Park For more information contact: Robert Marshall (see above) Saturday, April 6 (Marshall) Sunday, April 7 (Ezzo)

Schunemunk Preserve Sunday, April 14, Long Path (Marshall)

Harriman State Park

Thursday, April 18, Pine Meadow Trail (Marshall)

Sunday, April 21, Pine Meadow Trail (Marshall)

Sterling Forest State Park

Sunday, April 28, Southfields Furnace Trail (Buchbinder)

Bear Mountain State Park

Saturday, May 4, Twin Forts Trail (Ezzo) Sunday, May 5, Twin Forts Trail (Ezzo)

* HIGHLANDS CREW

Leader: Bob Moss, 973-743-5203 For details, call no more than one week before the scheduled work date. Tentative Schedule:

Clubs: Plan Now for National Trails Day, June 1

The 10th Annual National Trails Day will be celebrated Saturday, June 1, 2002. The focus of NTD this year is on the health benefits of hiking. Increase the physical and mental well-being of your members and community by hosting a National Trails Day event, and let the Trail Conference know of your plans: we will publicize them in the next issue of Trail Walker (send a notice of your event to tw@nynjtc.org or to TW at the NY-NJTC office).

Tips on planning your NTD event and incorporating the "Hike for Health" theme into it are offered online at the website of the American Hiking Society (www.americanhiking.org/events/ntd/ index.html).



Outdoor Expo Set for Monmouth County

An annual exposition of outdoor recreation gear and adventures is scheduled by the Monmouth County Park System to take place Sunday, April 28 from 10 am to 4 pm at Turkey Swamp Park, Georgia Rd., Freehold, NJ. The expo will feature the latest in outdoor recreation equipment and is designed to acquaint the public with the many different outdoor adventure opportunities available through lectures, demonstrations and mini-clinics. Members of outdoor clubs will be on hand to answer questions and give advice. Experience the park system's bouldering wall! Food can be purchased; camping will be available. Free admission and parking. Call Ann Marie Osnato, 732-842-4000 ext. 4240 for more information.

Sierra Club Singles Puts Out Welcome Mat

The Sierra Club Singles Section of New Jersey provides opportunities for singles with a love for the outdoors and concern for the environment to come together, have fun, and help protect the wilderness. Meetings are held in the Library of the Chathams; other events-speakers, hikes, social dinners, and the occasional old movie-are scheduled in various locations. For information, visit the group's webpage at http://njsierra.enviroweb.org/~singles/, or call a recorded message line at 973-364-7573. All are welcome, regardless of membership or marital status.

FOR & ABOUT

Our Members

* Congratulations go to former NY-NJ Trail Conference president Neil Zimmerman, who has been elected president of the board of the American Hiking Society, a national organization dedicated to promoting hiking and protecting hiking trails nationwide. Zimmerman has been a member of the AHS board for five

* The December/January issue of American Hiker, published by the American Hiking Society, profiled a past winner of the Trail Conference's Next Generation Award. Ed Walsh, who received the award from the TC in 1989, received an award from AHS in 2001 in recognition of his significant contributions to the development and maintenance of hiking trails. Ed, who once was the Long Path end-to-end coordinator for the Conference, has maintained trails in the Adirondacks and Green and White Mountains. He continues to be an avid hiker and rock climber.

* Peter Tilgner and Suzan Gordon received a Certificate of Appreciation from the Palisades Interstate Park Commission in December, recognizing their many vears of trail maintenance in the Palisades region. The two were particularly cited for their help in creating the Allis Connec-



Peter Tilgner and Suzan Gordon

Hill Trails in the newly created Sterling Forest State Park. Val

tor, Wild

Cat Moun-

tain, and

Indian

Cutaiar and John C. and Mary A. Yrizarry, all volunteers at PIPC's Trailside Museum & Wildlife Center, were also honored by the commission with certificates of appreciation.

New Life Members

The Trail Conference welcomes the following new life members: Ian Blundell, Paul Fazzari, Christian M. Frost, Anne Grob, David J. Klem, David Levner, John James Rowan, and Trudy Schneider.

A Life Membership to the NY-NJ Trail Conference is just \$400 for an individual; \$600 for a joint membership (two adults at the same address, 2001 rates; see page 12.). The next time you renew, consider becoming one of the Conference's more than 800 "lifers."



GET INVOLVED

Looking for a Few Good Volunteers



TC chain saw crew in '01

Maintainers Needed

As is evident in this issue's published schedules of trail maintenance workshops (see page 1) and upcoming trail crew work dates (see page 4), the time of peak volunteer trail activity fast approaches. Trail maintainers of all levels of skill and experience are needed throughout the New York-New Jersey region. Whether you prefer to work alone in the woods or with a group, there is a place for you as a maintainer. In return, you earn the satisfaction of keeping our trails safe and open for users now and in the future. Get more information online at www.nynjtc.org or contact staff member Larry Wheelock at wheelock@nynjtc.org; telephone 201-512-9348.

Wanted: Super Sleuths

The technology committee needs a super sleuth to ferret out information from paper files, maps, individuals, and the web to add to and improve the Trail Conference database of trails and maintainers. For example, the database has extensive information about trails, but not necessarily which maps they are on; data on length of service by individual maintainers is incomplete, thus impeding proper recognition of their contributions. A lot of this information gathering will test your map reading and trail knowledge; it's a perfect rainy day or winter pastime. Work at your own pace on a one-shot deal. Much of it can even be done at home if you have almost any database program or spreadsheet. The work to be done can easily be separated into either regions or topics so multiple people can participate. Contact Walt Daniels, wdaniels@bestweb.net to volunteer or for more information

Share Nature with Urban Families Training Date: May 18

If you would like to share your love of nature and hiking with others, consider joining the Trail Conference's Harriman Park Tiorati Circle Outreach program this summer. On Saturdays from June 29 through August 3, Trail Conference members will guide families visiting the park on short trail walks. A training workshop for leaders is scheduled for Saturday, May 18. Additional details and registration information will be published in the next issue of Trail Walker. Save the date. This program is cosponsored with the Palisades Interstate Park Commission and receives financial support from the Appalachian Trail Conference. It continues a very successful Tiorati Outreach program implemented last summer.

Drivers, Hosts Needed for AT Survey This Season

The Appalachian Trail Conference seeks logistical support for an important mapping project of the entire centerline of the AT using sophisticated Global Positioning System equipment. Volunteer shuttle drivers (available during the regular hiking season), residences, hostels, or other facilities where the AT surveyor could set up equipment and stay overnight (cost arrangements will be taken care of), and listings of any potential drivers, nearby hotels, or residences are sought. The data collected in this survey will be used not only for trail maps, publications, and geographic analysis, but will aid in trail protection by being available to federal, state, and municipal agencies, trail clubs, and for use in negotiations with the wireless telecommunications industry.

Restore a 19th Century Marker?

In January, the Trail Conference received the following note:

"On a recent hike along the Old Arden Road (which parallels the New York Thruway in Harriman Park), my husband and I paused to read the 4' vertical marker placed along the road in the late 1800s by the American entrepreneur Edward H. Harriman. The etching on the stone describes the Arden Road as the first experiment in building flat roads in hilly terrain in America.

"Unfortunately, the passage of time has rendered the stone practically unreadable. Forty years ago this interesting historical marker was still easy to read, but over the years we noticed the steady wearingaway of the lettering to its present practically unreadable condition.

"We believe this small slice of American history should be restored or replaced. To walk this road and to see the busy New York Thruway adjacent to it is to see history compressed before one's eyes."

-Marianne Van Blarcom

Is anyone interested in tackling this

VOLUNTEER PROFILE

Relishing the Files and Flotsam of TC's Past

Jules Orkin is every organization's dream volunteer: a person who sees a job that needs doing and does it.

Last year Orkin, who owns and operates a "small struggling new and used bookstore" in Bergenfield, NJ, and is a long-time hiker and TC member, wrote to the Trail Conference board: "Based on some

off-the-cuff conversations I've recently had with board members, staff, volunteers on the trail, and in my half-day visit to the office, I have the following opinion of the mood of the TC towards its archives: 1. The archives are important; 2. They should be kept and maintained; 3. At present, there are other more important matters and there is no money or staff time



Archivist Orkin with Howell cup

available to devote to the archives."

Most important, he began his letter with these crucial words: "I would like to volunteer to be the archivist for the Trail Conference."

And so he is.

In this issue (see below), Orkin contributes the first of what is intended to be a series of reports on his adven-

tures among the files and flotsam of TC history. As he inventories the collection, and invites contributions to it, he will share with TW readers his discoveries. Why does he do it? As might be expected of a bookshop owner, he enjoys researching. But also, he says, "Like most volunteers I speak to, I want to give back something to an activity I get much pleasure from.'

From the Trail Conference ARCHIVES

Jules Orkin, new volunteer archivist for the NY-NJTC, is not only cataloguing the Conference's extensive collection of historical papers, photos, and artifacts, he is alert for the stories they harbor. Mr. Orkin sends this tale—the first in what we hope will be a series of occasional reports from the Conference's history cabinets-about a drinking cup used by famed hiker and Hudson Highlands Park advocate William Thompson Howell (learn about him in the New York Walk Book). Both the cup and the story (condensed and edited for publication) were donated at Mr. Orkin's request by TC member Robert Schulz of

DRINKING CUP SPILLS A STORY AND A QUERY

Robert Schulz writes:

"In the late 1960s I hiked once in a while with the Fresh Air Club. Most of the members were on in years but still very active. Most often in Harriman Park, they met at a secret location called "the tombstone," near a rock which resembled a tombstone. It was located on a little knoll beside a rippling brook. There they had a crude open-front lean-to made of tree limbs, complete with a deacon seat, and would drink tea out of pots and cups that were stashed there. There were pots and cups stashed at other locations in the park

"Over the years, we would discuss William Thompson Howell, who had hiked with the Fresh Air Club, but was not a member. [Howell died in 1916.] It seems that in 1939, the club searched for the various places that Howell and his hiking companions stashed their cooking pots and such. The cache at Stalter's Spring was found and club members were of the opinion that no one had visited it since Howell's time

"On Saturday, June 21, 1969, I went

in search of Stalter's Spring and found the spring, but not the utensils hidden nearby. On September 21, 1969, I returned to Stalter's Spring and found the cups. There were six of them, and I took one home for safekeeping. It has until now been in my glass closet with instructions written on a piece of paper in it to give it to the Trail Conference if anything happened to me."

Mr. Schulz further notes that the Fresh Air Club disbanded around 1978, "after being around for about 100 years. At the time I hiked with them, women were not allowed, which may have been a factor in the decline of their membership."

He also poses this historical question: Just north of the spring is a slope of rock boulders. On a tree growing out of them is an ancient wooden sign that reads in faint letters, "Water 25 Feet. Bob Porny" Who is or was Bob Porny?

Readers: If you have the answer and would share it with us, please write to the Trail Conference office or send the archivist an email: bookstop@bellatlantic.net.

A Thank You

In addition to the contribution by Robert Schulz, another long-time Trail Conference member recently made a donation to the archives. William J. Myles, author of Harriman Trails, gave the contents of his historical collection of books, maps, and research. Among the notable items received by the archives were an almost complete set of maps by William Hoeferlin and a copy of Winbeam by Minnie Mae

Contributions of regional hiking memorabilia, photos, and stories are welcomed by the New York-New Jersey Trail Conference archives. Direct inquiries to the Conference office

-Jules Orkin. Trail Conference archivist

SHAWANGUNK CHALLENGE GRANT DONORS

The Following members contributed more than \$56,000 to the Shawangunk Challenge and helped the Trail Conference earn an additional \$25,000 from an anonymous donor for preservation work on the ridge. THANK YOU!

(Gifts \$500 and over)
Karen and K. Tucker Anderson, Robert
L. Boysen & Rose Marie Boysen,
Wanda Davenport & Martin A.
Cohen, Douglas K. Eads, Peter I. and
Janice A. Ford, John J. and Wanda C.
Giuffrida, James E. and Barbara
Hanson, John Ellingboe & Page
Hartwell, Gary Haugland, Jan Keithly
& Miklos Muller, Peter L. Kennard,
Philip L. and Melinda Kirstein, Mary
W. Mayer, Wendy J. and Hank Paulson, Neil B. and
Kathryn M. Rindlaub, Patricia Merritt Scott,
Phyllis Teitelbaum & Anthony Lunn, Orrin E. and
Sarah L. Tilevitz, Carol Zangara & Kevin

John W. Abbuhl, Helga Abel, Patricia B. and John Adams, Anita and Richard Adelman, Saul and

(Gifts up to \$499)

Betty M. Adelson, Richard J. Anderson, Susan B. Anderson, Burton M. Angrist, Richard C. Antonick Jr., Patrick J. Applegate, Moshe Arad, Jill H. Arbuckle, Alan Arnold, George M. Aronson, Michael J. Ashworth, Jess Auerbach, Robert P. and Joan T. Augello, Frances Boyes Ault, Ingram C. and Christie S. Austin, Annette Bacilo, Ted Baker, Alexander and Margaret Bancroft, Sarah Barnaby & Juan Martinez, Kevin D. Barron, Robert L Barrows, Christopher K. Bastedo, William B. Bates Jr., Kurt W. Bauereiss, Richard E. and Andrea Beaman, Anthony R. Becker, Maria Bedo, Victoria Jo Beerman, Robert Bender & Loretta Nash, Michael Bender, Vaclay F. Benes, Barbara I Benjaminson, David S. Bennett, Edna and Laszlo Berkovits, Thomas R. and Nancy M. Berner, Bernard R. Bernstein, Jey Kent Bien, Edith A. Biondi, Anne Marie and Stephen Blancato, Arnold J. and Debra R. Blank, John B. Blenninger, Philip Blocklyn, Peter W. Blom, James F. Boddorf, Murray Bodin, John A. Boehning, Kenneth F. Bohne, Michael J. Bolotsky, Elizabeth B. Borden, Doris Bosworth, Harry F. Bott, Kevin Brady, Mike Braude, Daniel E. Breau, Roland Breault, Paul W. Brennan, Walter E. Britt, Alice M. Broquist, John and Patricia Brotherton, Margaret W. Browar, Jim and Gail Brown, Thomas G. Brown, Vladimir R. Broz, James A. Brydon, Christopher and Suzanne Bujara, John W. and Eliza L. Burdzy, Annette Burgess, Olive Burkitt, Michael J. Burns, George H. and Geraldine Byrne, Charles T. Calabrese, James M. Callen & Rina Slavin, Russ Cannizzaro & Diane Cannizzaro, Rob and Ellen Carter, John R. Casmer, March and Philip G. Cavanaugh, Po Shan Cheah, Adolph O. Cherot Jr., Robert J. Chervy, William L. and Marie Chiappane, Jean Christie, David E. Church & Liana Hoodes, W. Allen Churchill, John L. and Marion Clark, Vincent R. Clephas, Brian A. Coan, Arlene Coccari, William S. Coffin, Neil Cohen, Richard Cohn, Dave B. and Donna Colavito, Peter Coleman, Herbert J. Coles, Rocco Coluccio, Eileen Comerford, Robert P. and Josephine Conger, Chris Connolly, Geof Connor, Erwin F. Conrad, Camille S. Cooper, Henry G. Corey, Christopher and Elizabeth Cornell, Michael C. Cox, David S. Cronen, Margaret Cushing, Richard Cutter, Iwona Cynk, John F. and Marge F. D'Amico, Lawrence G. D'Oench, Paul L. D'Ulisse, Stuart M. D'Ver, Mark J. Dallara, Andy J. Damato, Kim L. Darrow, Christopher B. Davis, Jack W. Davis, Gregory H. and Virginia S. Deatz, Peter A. DeBaun, Carol J. Dempster, Claire dePerrot, Philip and Chris DeRoberts, Donald B. Derr & Carol Derr, Martin Diennor, Richard B. Diffenderfer, Gregory and Nanci DiNome, Robert E. Dinse, Rose Dittus, Rosanne T. Dobbin, Benjamin and Jeanne Dobrzynski, Barbara Docktor, Delight W. and Paul M. Dodyk, Keith C. Doell, Paul T. Donoghue, Edmund J. Dunn, Mark C. Dye, Alexandra Dzubak, Mary Ellen Eardley, Arthur H. and Nancy Ebeling, Joan Ehrenfeld & David Ehrenfeld, Vincent Ellison Jr., Michael and Marjorie



The challenge: Raise \$25,000 for Shawangunk protection from Trail Conference members to get an additional \$25,000 from an anonymous donor. Within just a few weeks of that offer at the end of 2001, a winning response from TC members made the challenge a done deal. By the end of January, Executive Director Edward Goodell reported that nearly 600 members had contributed over \$56,000—more than double the goal.

Goodell thanks all who contributed to the Shawangunk cause, and notes that the Conference is moving forward with its effort "to add the Shawangunk Ridge to the 'permanently protected' category that includes Storm King Mountain, Minnewaska, Sterling Forest, and Schunemunk Mountain."

See Advocacy, page 3; to keep up with news of protection efforts, visit www.shawangunkridge.org.

Engber, Jeanne B. Epstein, Henry Erikson, Jay A. Erlebacher, Fran L. Erlitz, Leonard and Nancy Esposito, Russ Ethington & Nancy Sweet, Margaret H. and Donald Eucker, Sheila C. Ewall. Christopher Ezzo, Charlotte Fahn, Edwin C. Fancher, Frances B. Fanger, Frederick Hyde Farmer, Donald E. and Mary Sue Farquhar, Benjamin Fazio, David L. Felsenthal, Sanford Felzenberg, Noel S. Fernandez, Colleen Idell Filak, Jonathan File, Adam J. Filipowski, Diderik E. Finne, Irving and Sydell Fishman, John F. Fitzpatrick, Penni J. Flick, Jim M. and Roseline S. Flynn, Robert L. and Judy Foester, Ronald R. Fontana, Susan Forester, Kevin L. Forman, Don D. Fornuto, Larry Fox, Kathleen M. Frake, Jakob Franke & Gely Franke, P. Wayne Frey, Gregory Frux, Hank and Linda Funsch, Ed J. Gaffney, Katharine and William Gaillard, Clark H. Galloway, Jack Galusha, Diane Gamgochian, Robert J. Gawel, John H. Gebhards, Jane Geisler, Sam Gellens, William H. Gelles Andrew J. and Anita D. Genna, Kenneth P. George, Clifford Norman Gerenz, Susan Gerhardt & Barry Gerhardt, Frances V. Gibbs, Geoffrey Gibson, Edward N. and Nancy T. Gifford, Chris Giffuni Bessie Jenny Giges, Michael S. and Karen L. Gilbert, William R. Ginsberg, Andrew Gogates Barbara Goldberg, Peter J. Golden, Joel Goldfarb & Liz Weinshel, Eric Goldstein, Alfred Goldstrom, Brian Goodman, Joan B. Gossner & Will Ortiz, Stacy Gould, Daniel Greenwald, Lalla R. Grimes, John Grob & Anne Grob, Sara and Dennis Gronim, Harold Grossman & Chana Mesberg, Susan Grossman, Marvin Grumet, Anthony J. Guadagno. James T. Guastavino, Addie Haas, David J. and Glenda S. Haas, Robert Haemmerle, John Haertlein, Fred I. Hafele, Ursula I. Hahn, Alex Haimovich, Dr. Thomas B. Hakes, William H. and Eleanor Hamilton, Evelyn Hammaren, Deborah E. Hammond, Tom J. and Carolyn Hanlon, John M.

Robert W. Heil, Sidney B. Heimbach, Joseph P. Henderson, Donald L. Hendrickson, Tom Hennigan, Stephani and Frank Herold, Peter Herrmann, Charles Heuer, Henry E. Heyzer, Mary M. Hilley, Herbert L. Hochberg, Gilbert Hoffman, Leonard and Susan Hollander, Mike J. Holman. Michael Holober & Melissa Hall, Ellen Holt, Judith and Thomas Honohan, Carol H. Hosdale, Leonard J. and Dorothea Houston, Jay Hui, Kenneth and Mei Be Hunkins, Thomas J. and Annette E. Illing, Howard I. Israel, Lance Jacobs & Esta Shapiro, Robert P. Jacoby, Henry A. and Ellen A. Jamin, Eugene and Adele Jaroslaw, Steven A. Jervis, Peter P. Johnson, Robert J. Jonas, Robert A. Jordan Jr., G. Steve Jordan, Thomas J. Joyce, Joyce C. Judson & Morris R. Judson Jr., Matthew S. Kane, Howard Kaplowitz & Robert Gaudreau, Edward C. Katz, Richard Katzive, Robert J. Kelsey, Joyce Kendall, Richard G. Kenna, James F. Kenny & Viola Ortiz, Larry Kern, John T. Kesich & Emily Rizzo Frederick K. and Jo Kies, Edward D. Kleinbard, Stephen and Ann Klepner, Wayne A. and Rosemary Knapp, Judith R. Knie, Janet C. Kohler, William R. Kohout, John L. Kolp & Cinthia Seibels, Chad Kopp, Jack and Judy Kossover, David K Krane & Shelley Norton, Peter L. Kraus, John F. Krebs, E. Donald Kress, John S. Krtil, Stuart J. Kurtz Margaret LaBelle, Robert J. LaMagna, Paul Lanzillotta & K. Ayers, Dr. Art Lebofsky, Steve Legenhausen, Fran Lehen, Phyllis Lennert, Richard W. Leonard, Ann B. Lesk, Joan and Norman M. Levine, Julius and Hermine Levine, Richard Levine, Mark Levy & Celine Keating, Barnet M. Levy, Sally Lewis & Marshall Katzman, Kerith Lewis John P. Linderman, Singrid E. Lindo, William H. List, Patricia Livingston, Helmuth H. Loddigs, Philip A. Lofters, James A. and Luanne P. Loniak, C. James Lovett & Mary Wilner, Alfred A. Luongo Richard E. Lutringer, Larry A. and Frieda Luxenberg, Len and Liz Lyon, David Mack, Robert Madden & Cynthia Chazotte, Philip Magasich. Leon S. Maleson, Lawrence E. Mals, Joel and Ruth Mandelbaum, Paul N. and Annette S. Marcus, Brian Markey, Robert E. Marshall, Sally B. and James H. Martin, Ernest P. Massardo, William B. Mather Jr., Virginia S. Mattice, Timothy M. McCann, Michael A. McCarthy, James W. and Joan K. McCoy, John G. McCullough, Patrick McGloin, Marsha Melnick & Susan Meyer, Rick and Joan Meril, Robert W. Messerschmidt, Paul Mikolay & Joan Albert, Asher Miller, Daniel R. and Peggy E. Miller, Randy and Mara Miller Richard T. Miller, William C. and Ilona A. Miller, Elizabeth G. Mindlin, Richard S. Mitick, Robert W. Montgomery, Betty Moran, Thomas C. and Ruth Morgan, Charles G. Morrison, Rhoda D. and Paul E. Morrisroe, Steven R. and Suzanne L. Moses Gail N. Mulvihill, Dagi K. and John R. Murphy, Anne M. Murray, Hugh H. D. Murray, Fusaye Nagasaki, Marie D. Nardino & William Radzelovage, Michael C. Natale, Ben and Lisa May Nathan, Harold and Helen Nestler, Robert E. New, Gwen L. Nichols, Bekki Nicol & Ralph Martino, Daniel North, Lynn Northrup, Michael O'Connell, Antonio Orsini, Raymond Osinoff, Helen Ostrowski, Robert A. Ouimette, Dean F. and Lorrie Paccioretti, Peter S. Paine Jr., Donna M. Paino & Caryl Leong, John Palczynski & Pat Laverty, Carol B. and Eugene J. Pantuck, Gregory Papa, Patty Lee Parmalee, Ronald and Patricia

Hanrahan, Ellen Key Harris, Nancy G. Hassanein,

Passaretti, Paul T. Pasternak, Gladys C. Pendergast, William F. and Mary H. Penny, C. Jones Perry Jr., James A. Perry Jr., David Pinto, Gale and Louis Pisha, Steven R. Plotnick, Junius L. Powell Jr., Kathleen Powell, Paul K. Praus, Paul N. and Joan Prentice, Robert H. and Joann Preusser, Jane Ruth and Charles Prussack, Jane M. Puccio, Susan Puretz, Christopher B. Putnam, James A. Quinn, Phil Quinn, Joel P. Rabin, Joe Raiola, Howard Rakov, Dale L. Ramsey & Sarah N. Schindler, Timothy M. Rankin, Paul C. Raso, Werner Rausch, Michael L. Rea & Joan C. Rea Alex and Susan Reeves, Tom W. Regan, Jane Restani, Chris Reyling & Lorraine Valentine, Paul Rhinehart, Herbert J. Richman, Steven and Sandra Richman, Wayne and Monica R. Richter, Linda Joy Rienecker, Louis W. Rissland, Julie Robbins & Joseph Pierson, Stanley and Jenny Roberts, Robert Roe, Sig

and Dorrie Rosen, Jack Rosenbaum, Zehava S. Rosenberg, Ellen Ross & Bob Casar, Robert H. Roth & Donna Cheung, George Roth & Chris Asmann-Finch, John James Rowan, Peter M. Rowe, Pat and Mike Ruscigno, Joan L. Russo, Emil J Ruter, Consuelo Ruybal, Eleanor Salmon, Jeff C. and Melissa A. Salton, Warren R. Samuels, Maria and Anthony J. Sarro, Michael Sasse, Neil C. Schaefer & Harriet Rzetelny, Murray Schechter, Rosanne Schepis, Donald R. Schmidt, Trudy Schneider, Marypat and Todd Schreibman, Jane Schroeder, Richard D. Schultz, Luise H. Schwabe, Elizabeth Schwartz, Steve R. and Susan J. Schwinn, Paul E. Scraggs, Robert A. Seder, Robert M. Segal, Richard and Thea Seibel, Roy Sengstacken, John H. Seymour, Lawrence M. Shapiro, James Shearwood, James R. Sheil, John W. Sheppard, Bob C. Sickley, Sybil J. and Patrick Sidelman, Ann L. Siebert, Jerome Siegel, Richard S. Siegel, Karen Silberbauer, James B. Simpson, S. Aaron Simpson, Jim Simpson, June P. Slade, Jim Sligar & Diana Sattelberger, Harry J. Smith, Norman J. Smith, William W. Smith, Brian and Natalie N. Sniatkowski, Edward Sobin, Richard E. and Lee Sparrow, Erik S. Spencer, Paul G. Spens, David Spiwak, Marguerite St. Palley, Ken L. Stahl, Judyth Stavans, Kathleen Stein, Linda Stein & Paul Vidich, Vicki Steinhardt, Benjamin Sterman, Phyllis A. Stewart, John F. Stoffel, William Stoltzfus Jr. & Janet Stoltzfus, Donald P. Strauss, Lewis H. and Jill Strauss, David P. Stuhr, Paul Sutherland, David Sutter & Naomi Sutter, Mark Swanek, Cathie Swyka & Steven Goldberg, Irene R. Szabo, Betty J. Tabor, Mary G. and Michael Tannen, Todd M. Thompson, James A. Thompson, Althea S. Thornton, Carl E. and Victoria A.D. Thune, Howard Tokosh, Arthur W. and Nancy Tollefson, Abba A. Tor, Fred C. Tourelle, Alice L. Tufel, Thomas N. and Diane Tuthill, Marty A. Tyce, Lynn R. Uhrig, John and Diana Valenti, Ernest V. Valera, Christie Van Kehrberg, Alan J. VanAntwerpen, Charles VanBuren, David E. VanDuyne, James L. VanTassell, Renee P. Victor, Luis M. Vieira, Geoffrey Vincent, Matthew Visco & Lisa D. Visco, Richard E. and Elizabeth Voigt, Karl J. Volk, Paul J. Waclawski, Donald E. Wade, Peter F. R. and Susan Walker, Edward J. Walsh & Eudora Walsh, William C. Ward Jr., Robert J. Ward, Ann C. Watts, Paul Wehner Jr., Larry A. Wehr, Steve D. and Grace W. Weinstein, Georgette Wein & J-C Fouere, Hyman and Charlotte Weiss, Lisa A. Weiss, Arnie L. Weitzman, Patrick G. Welsh, Barbara Westergaard, Lloyd G. Westerman, Jav Westfall, Cyrus B. Whitney, Leonora H. Wiener, George Willenbacher, Jane Ann Williams, Robert J Williams, Evans Wohlforth, Henry L. and Gene M. Wojtyla, Sondra Wolferman, Hanson Wong, David V. and Naola B. Woolf, Roy F. and Patsy Wooters, Paul Wulff, Joel Yarmush, George M. Yocher, Carol E. Yorke, Peter Z. Zadis, Kim L. Zalent, James Zeller, Darlene and William Zellner, Nancy K. Zimmerman, Aristide R. Zolberg, Seymour Zubkoff, Martin Zumsteg, Dan Zwanziger, Lilian

CLUBS

Adirondack Mtn. Club/No. J. New York Hiking Club Somerset County Hikers Campmor Environmental Team Bruderhof Communities - Catskill At Your Own Risk Hiking Club by Joan Ehrenfeld

Walking through a hemlock grove is like no other experience on a hike in the northeast. On even the most brilliantly sunlit day, the shade and the enveloping cool, moist air come as a surprise. Hemlocks occupy a unique role in eastern forests, so an appreciation of their biology and place in the woods is a fitting way to introduce a column on the ecology of the lands through which TC members pass.

Eastern Hemlock (scientific name Tsuga canadensis) is a member of the large pine family, but there are only three other species of hemlock in North America (one rare type in mountains of North Carolina, and two of the forest giants of the Pacific Northwest). Our hemlock ranges from northern Michigan, across southern Ontario and Quebec

to Maine and Nova Scotia, south to Pennsylvania, and then down the Appalachian Mountains just into Georgia. It is a tree of extreme traits—more shade-tolerant than any other tree in the northeastern forest, and capable of growing bigger and older than most other trees in the region.

Unlike most other trees, whose seedlings require some light to become established, survive, and grow, hemlock seedlings can persist in the dense shade cast by their parents. Hemlock forests have an unusual appearance—there are few other plants growing in the understory, as it is too dark for all but a handful, and among that handful, hemlocks are the only young

> trees. In virtually all other types of forest, there is a diversity of herbs, shrubs, and young trees; not so in hemlock stands. New seedlings grow slowly, sometimes only one to two inches in the first year, and a plant can stay that small for as long as 100 years-just surviving, hardly growing-until a bit more light becomes available and it turns into a respectable-sized

tree. Once having survived and grown, hemlocks can reach extraordinary ages and sizes: up to 1,000 years old, 7 feet in diameter, and more than 160 feet tall.

Hemlocks require environments that are relatively cool and moist. For this reason,

to the New York City Department of En-

vironmental Protection, 71 Smith Ave.,

Kingston, NY 12401. Once permits are

ready, applicants will be notified and can

pick them up in person—provided they

present a government-issued photo ID.

Permits will not be issued to anyone other

than the applicant, nor will they be mailed.

People with questions about new permits

may call 800-575-LAND. Applications for

use of city-owned watershed lands are also

available at town halls and local tackle/

sports shops, or can be obtained online at

www.ci.nyc.ny.us/html/dep/html/.

pure hemlock forests are usually found only on north- or east-facing slopes, or in narrow ravines that shade the ground during long summer days. The soil under the hemlocks is also notable. The blanket of slowly decomposing needles forms a thick layer of organic material above the mineral soil; it is soft and springy to walk on and retains the moisture so necessary to the plant's growth. This layer may contain most of the tree's feeder roots—in essence, the tree is perched above the soil on a surface of its own creating.

Tragically, a new problem is further reducing our hemlock stands, and threatens to eliminate them. The hemlock woolly adelgid, an insect pest inadvertently imported from Asia, is causing the decline and death of hemlocks in a belt from North Carolina to Massachusetts. Beetles that eat the adelgid have been introduced, but the future of the Eastern hemlock in our forest community is still in doubt.

Joan G. Ehrenfeld is a professor in the Department of Ecology, Evolution, and Natural Resources, Cook College, Rutgers University. She chairs the Science Advisory Committee of the NY-NJ Trail Con-

Note: The TC plans to initiate a woolly adelgid monitoring program. Watch future issues of TW for details.

Mohonk Offers Internships The Mohonk Preserve is accepting ap-

The Daniel Smiley Research Center is accepting applications from freshman or sophomore college students for the 2002 Schaefer Summer Research Internship. The Schaefer Intern will collect daily baseline data and participate in land management research projects. For information and to apply, please call 845-255-



Canoeing • Kayaking • Whitewater Rafting 2 Riverfront Campgrounds Monthly Learn to Canoe and Kayak Days

New & Used Canoe and Kayak Sale

1-800-FLOAT-KC

Box 87, Jewett, NY 12444/Tel: 518-734-4580

Hemlock forests were once much more abundant in this region, especially in the Catskill and Adirondack Mountains, However, the bark contains high concentrations of tannin; this chemical helps the tree by warding off insects and other pathogens, and inhibiting decay organisms, but also is the basis for turning hides into leather. Extensive tanneries operating during the mid to late 1800s stripped these woods of their hemlocks, and the dry, warm conditions in the logged stands prevented any hemlock seedlings from surviving.

plications from junior or senior high school students and freshman or sophomore college students for the 2002 Thom Scheuer Land Stewardship Internship. The intern will assist in basic ranger duties and be responsible for a special project and a written report. For information and to apply, call 845-255-0919.

Dingmans Ferry, PA 18328

www.kittatinnv.com

IMPROVE YOUR SCIENCE

Environmental Science for Non-Scientists

Saturday, April 13

This day-long seminar will provide activists and others interested in the natural world with a basic understanding of the science underlying many of the conservation issues of our day. Planned topics include: air pollution and acid rain, forest ecology and invasive species, landscape ecology, habitat fragmentation, ecological restoration, and more. Instruction will be led by Peter Anderson, physical geographer, and other West Point faculty. Location: Ramapo College, Mahwah, NJ. Public transit accessible. To register, contact Jill Hamell, jmh@pobox.com; 973-463-1881. Sponsored by the NY-North Jersey Chapter of the Appalachian Moun-

Vernal Pool Workshop

Saturday, March 16

Vernal pools, though ephemeral, provide habitat for many species of amphibians, insects, reptiles, plants and other wildlife, and New Jersey officials seek volunteers to help map and monitor the state's inventory of such sites. The Endangered and Nongame Species Program of the New Jersey Division of Fish and Wildlife will be holding two training seminars for vernal pool volunteers. Each training will be an all-day crash course on vernal pool biology and survey methods. The training entails both lecture (2 hours) and field (4 hours) components. It is intended only for serious volunteers who are willing to wade hip-deep in water, often during cool springtime nights. In northern New Jersey, training will be held Saturday, March 16 (snow date April 6) at the Lord Stirling Environmental Center, from 9 am to 4 pm.

To register online, go to http:// www.njfishandwildlife.com/vpoltrn1.htm.

্রক্ত Pinewoods Folk **Music Club** Concerts. singing parties, workshops,

musical weekends, informative newsletter. Member discounts, friendly people.

Email your name & address to info@folkmusicny.org to get a free copy of our newsletter or write to: Folk Music Club, 450 7th Ave. #972, NY, NY 10123; www.folkmusicny.org FolkFone: 212-563-4099

New NYC Watershed Permits Required for Recreational Use

If you wish to use NYC-owned watershed lands, you must apply for a new comprehensive permit—a general Public Access Permit-that will, hiking and hunting on certain designated lands in the watershed. People who currently hold fiveyear or lifetime boating permits for the reservoirs may keep those permits, but they still will need to apply for a new Public Access Permit. And anyone who has a fiveyear fishing or hiking permit will be mailed an application for a new one by March 1, as will all registered boat owners and hunting permit applicants. Applications also may be picked up at town halls and bait and tackle shops in the watershed and at Department of Environmental Protection police precincts. Forms also are available online at www.nyc.gov/ watershedrecreation.

Completed applications must be mailed

HILLTOP ACRES RESORT
Small resort near Hunter Mountain in Northern
Catskills, Beautiful mountain view. Private lake & woods. Ideal for hiking, skiing or relaxing getaway. Central European cuisine. Modestly priced. Open all year.

www.windham-area.com/hilltopacres.htm

CONTRIBUTIONS

TORREY SOCIETY

(Gifts \$500 and over)
Lawrence Braun, Adolf W. Forst, John Gunzler & Marianne Gunzler, Donna Kirchner, Michael J. and Sandra S. Mandel, Douglas F. McBride, Philip Mindlin, Joe H. Moreng & Linda W. Moreng, Dr. Albert Rosen

DONORS

(Gifts up to \$499)

Robert Ambaras, Daniel L. Antognini, Craig L. and Wendy A. Armstrong, Werner O. Bachli, Denis Ballance, Benjamin Baxt, Sherri Biscan, Jack and Susan P. Bolnick, Jonathan Brandt, Richard Brause, David W. Buell, Thomas Check, Martin W. and Rae Janet Cohen, John F. Connell, Damon W. Cook, Berteline Baier Dale, Wanda Davenport & Martin A. Cohen, Jeanmarie Davis & L. Littlefield, Carole A. Ehleben & Donald G. Ehleben, Carl and Eve J. Emont, James C. and Gail P. Ewin, Ron A. Farese, Lou Feeney, Tim Finneran, John F. Fitzpatrick, Robert J. Flynn, B. Harrison Frankel & Phyllis Frankel, Robert S. Franzblau, Doris E. Goodnough, Robert W. Grady, Rona G. Green, Lawrence and Helen Gross, Ann Guarino, Gregory Guderian, Jill M. Hamell, Ruth Harwood, Nancy G. Hassanein, Edward Z. Hawkes, C. Edward and Ann Hayes, Jan Hesbon & Jo Becker, Paul J. Hoffman, G Malcolm and Anne Holderness, Leonard and Susan Hollander, Paul J. Hoyt, April Keenan, Howard D. Kessler Jr., Stephen and Ann Klepner, Herb K. and Deborah A. Kuehlke, Keith P. LaBudde, Leonard M. Leiman, Judy Levine, Rosanne Levitt, James A. and Luanne P. Loniak, Kenneth H. and Linda Z. Malkin, Max G. and Jane A. Martinez, Seth L. McKee & Ellen Butowsky, Edward Mertz, Nikolaos D. and Valerie Monoyios, James Hugh Morgan, Buzz Nesti, Allen I. Newman, Barry Olmezer, Antonio Orsini, Richard B. Palmer, Anthony V. and Domenica Paterno, Margaret and Cyrus Pecoraro, Robbin Taylor Peirce, Robert E. Philpot & Mary

Ganim, Stephen I. and Paula Plant, August Preschle, Carol A. Quinn & David W. Mayo, Jeff S. Raskin, Julie Robbins & Joseph Pierson. Douglas H. Robins, Alan S. Rojer, Roger Roloff & Barbara Petersen, William P. and Debra A. Romano, Ronald S. Rosen & Marilyn Rosen, Neal B Rosenau & Hedda Ribolow, Dora Rosenbach, Paul Rosenberg, Marc P. Ryan, Rosanne Schepis, David Schiff, Noel P. Schulz, Paul C. Schwartz, Melvin J. and Helga Schwartz, John S. Seinoski, Ira Shapiro & Regina Silvers, James R. Simpson Jr, Brian and Natalie N. Sniatkowski, Harry B. and Yetta Sokol, Donald B. and Janet B. Steig, Nick Styranovski, Raymond Sullivan, Mark Swanek, Roger C. and Carol A. Swanson, Rudy Templin, Pierre Tonachel, Abba A. Tor, Johanna Triegel, Royal and Phin Tuthill, Roger and Jessie Vellekamp, Janice M. Vicine, Joan Wagner, Lloyd G. Westerman, Carol F. Willey, Karen F. Wojtyla, Peter Wolff

MATCHING GIFT COMPANIES

JPMorganChase Prudential Transamerica Foundation General Re Corporation Readers Digest

CLUBS

Thendara Mountain Club - Sterling Forest Adirondack Mtn. Club/No. J. - Sterling Forest

RECOGNITION GIFTS

Gift Donation to honor Phyllis Coneys Peter Herrmann

FOUNDATIONS

The Bobolink Foundation

BEQUEST TO NYNJTC

FOR WOMEN

15 Victoria Lane

Estate of Adolf W. Forst

LETTERS continued from page 2

great surge of pride in our country and all that it represents. But when I read the article I found myself concerned.

Yes, the trail is not a place for political or religious symbols. I agree. But that is not what I am seeing in the picture. Yes, the trail should give us nature in its purest state, but what is that thing in the background? I think it is the Bear Mountain Bridge. And I think that the 9W bridge is also visible. Looking down on those structures from Anthony's Nose has never bothered me, but I guess it bothers Mr. Wheelock.

If a large, permanent pole with lights and a plaza had been erected atop Anthony's Nose maybe I'd be concerned, even though it would be a great place to display our country's symbol. But the flag pictured is clearly on a thin tree trunk placed in a pile of rocks, certainly not permanent. Considering the enormity of the 9-11-01 events, I think that Mr. Wheelock should be proud that his country's flag was flying so proudly, rather than worrying about political correctness. Lighten up. Next it will be blazes, and then bog bridges, and then what?

I think it more important to say God Bless America.

Norman T. Marten, Jr. Chappaqua, NY

I am an American; born in Brooklyn, NY. I do not believe that our trails and nature preserves are the places for flags. Wave the flag on your own property. America is beautiful; we don't have to dress it up to demonstrate that.

Stan Mandel Somers, NY

Still a Haunting Absence

I found Glenn Scherer's lead article "The View No More" (November/December *Trail Walker*) very poignant. It was sobering to read in print sentiments that I have felt. The tonality of his piece was much appreciated.



QUALITY OUTDOOR GEAR AT COMPETITIVE PRICES

Stop in on your way to the Catskills or Gunks, exit 113 off NY Rte 17... We're chock-full of great gear & info! Local Trail Maps & Guides, Boots, Packs, Tents, Poles, Clothing, Stoves, Filters, Cookware, and tons of other great hiking & backpacking gear... TAKE A HIKE to Wurtsboro and check us out!

10% DISCOUNT NY-NJTC and ADK Members

SULLIVAN ST. WURTSBORO, NY (At the intersection of NY Rt 17 and Rte 209) see our web site for map & directions

845-888-HIKE

www.catskillhikes.com

I traverse Sterling Ridge on Route 17A on my commute home from my job in Paterson regularly. On a crystal clear day in the late fall and winter, I can catch a glimpse of the Manhattan skyline fronted by a wondrous rural vista. It is a stunning juxtaposition of the great metropolis with what remains of the bucolic beauty of Orange County. Now, the dominance of the twin towers in that fleeting one second glimpse of the city is no longer; its absence filling me with the hope, more than ever, that we human beings will strive to resolve our differences peacefully.

Russ Layne Chester, NY

Congrats on Year #1


I would like to offer my congratulations to Ed Goodell on the occasion of his first anniversary (March 5th) as Executive Director of the Trail Conference.

In successfully directing TC operations during last year's difficult transitional period, he has lived up to the expectations held for him.

With his "rookie year" a memory now, we all look forward to his continued enthusiastic leadership in providing further TC achievements in the preservation of open space and hiking trails.

Pete Heckler Oradell, NJ Member, NY-NJTC Board of Directors

Send letters to the editor to the Trail Conference office or to tw@nynjtc.org. Please sign your complete name and include your ty and state of residence and phone num-





& OUTERWEAR
• BIKE TOURING
• CANOES & KAYAKS


• BACKCOUNTRY & X-C SKIING Visit our Retail Store: 810 Route 17N, Paramus, NJ (201) 445-5000 or Call 1-800-CAMPMOR

r Call 1-800-CAMPMO! (1-800-226-7667) For a Free Catalog

Banff Mountain Film Festival World Tour Comes to North Jersey!

Tuesday, March 12, 2002, 7:00pm Wilson Auditorium, Fairleigh Dickinson University, Hackensack Campus

Tickets Available Only at Campmor \$12 (\$8 students with school ID) or \$15 at the door (tickets available after 2/11/02 - sorry, no additional NY-NJ Trail Conference discount)

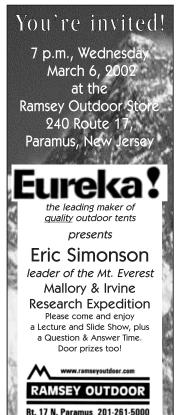


Adastra West, Inc.

Walking · Hiking

Day Trips · Vacations

Instruction - Growth





Hikers' Market Place

NY-NJ TC member? ☐ YES ☐ NO ☐ JOINING NOW

Please order by circling price

, ,,		Retail	Member	P/H	Total
Official Conference Maps					
NEW!! North Jersey Trails (2002)		\$7.95	\$5.95	+.95	
NEW!! Harriman-Bear Mountain Trails (2001)		\$8.95	\$6.75	+.95	
Sterling Forest Trails (2000)		\$7.95	\$5.95	+.80	
East Hudson Trails (1997, rev. 2000)		\$8.95	\$6.75	+.95	
West Hudson Trails (2000)		\$7.95	\$5.95	+.95	
Catskill Trails (2001) & see combo		\$13.95	\$10.45	+\$1.10	
Kittatinny Trails (2000)		\$12.95	\$9.75	+\$1.10	
Shawangunk Trails (2000) & see combo		\$9.95	\$7.75	+.95	
South Taconic Trails (1988, rev. 1998)		\$4.95	\$3.75	+.65	
Hudson Palisades (1991)		\$5.95	\$4.75	+.80	
Books					
NEW!! Day Walker (2002)		\$19.95	\$15.95	+\$3.00	
NEW!! Hiking Long Island (2002)		\$19.95	\$15.95	+\$3.00	
Catskill Trails: A Ranger's Guide to the High Pea	aks	ψ.σ.σσ	ψ.σ.σσ	. 40.00	
Book One: The Northern Catskills (2000)		\$14.95	\$11.95	+\$1.75	
Book Two: The Central Catskills (2000)		\$14.95	\$11.95	+\$1.75	
Scenes & Walks in the Northern					
Shawangunks (1999) & see combo		\$10.95	\$8.75	+\$1.75	
Scenes & Walks in the					
Northern Shawangunks (1999) Hardcover		\$17.95	\$14.50	+\$3.00	
NEW!! New York Walk Book (2001) & see com	bo	\$19.95	\$15.95	+\$3.00	
New Jersey Walk Book (1998) & see combo		\$15.95	\$12.75	+\$3.00	
Iron Mine Trails: NY-NJ Highlands (1996, rev. 1	999)	\$8.95	\$7.15	+\$1.75	
Health Hints for Hikers (1994)		\$5.95	\$4.75	+\$1.75	
Doodletown-Hiking Through History in a					
Vanishing Hamlet on the Hudson (1996)		\$12.95	\$10.35	+\$2.50	
Harriman Trails Guide (1999)& see combo		\$16.95	\$13.55	+\$3.00	
Long Path Guide to NY/NJ (1996)		\$9.95	\$7.95	+\$1.75	
Nature Walks in New Jersey (1998)		\$12.95	\$10.35	+\$2.50	
50 Hikes in New Jersey (1997, rev. 1999)		\$14.95	\$11.95	+\$1.75	
Best Hikes w/ Children in the Catskills &					
Hudson River Valley (1992)		\$14.95	\$11.95	+\$1.75	
Best Hikes w/ Children - New Jersey (1992)		\$12.95	\$11.95	+\$1.75	
A.T. Guide for NY & NJ (1998) w/ 6 maps		\$19.95	\$15.95	+\$2.50	
ADK Guide to Catskill Trails (1994, repr. 1998)		\$16.95	\$13.55	+\$2.50	
Palisades: 100,000 Acres in 100 years (2001)		\$27.50	\$22.00	+\$3.00	
Combo-Packs					
Catskill (5-map set & book)		\$27.80	\$21.60	+\$2.50	
Harriman (2-map set & book)		\$22.40	\$17.55	+\$2.50	
NY & NJ Walk Books		\$32.35	\$25.85	+\$5.00	
Shawangunk Combo (4-map set & book)		\$17.90	\$13.95	+\$2.50	
		,	,	Ţ	
The Personal Touch					
Hiking Cap		\$12.90	\$10.50	+\$1.50	
Long-sleeve Denim Shirt <i>Circle:</i> S M L XL		\$29.90	\$23.90	+\$3.95	
Polo Shirt (Forest Green) Circle: S M L XL		\$19.90	\$15.50	+\$3.50	
NY-NJTC T-Shirt Circle: L XL		\$13.95	\$13.95	+\$2.50	
Harriman Map Bandanna		\$6.95	\$5.25	+\$1.25	
Conference Logo Patch		\$2.50	\$2.50	postpaid	
Long Path Logo Patch		\$2.75	\$2.75	postpaid	
Conference Logo Decal		\$.85	\$.85	postpaid	
				Subtotal	
Postage/handling from above, or \$6.00, which					
New Jersey Residents add 6% tax*					
TOTAL ENCLOSED \$					
	Method of Payment:				
NAME	☐ Check or money order enclosed				
ADDRESS	☐ Visa ☐ Mastercard ☐ Amex				
1	1				

Card #

Make check or money order payable to NY-NJ Trail Conference, and mail to: 156 Ramapo Valley

Road, Mahwah, NJ 07430. For a full descriptive catalog, please write or call 201-512-9348.

*Tax must be paid by NJ residents on books, maps, misc., but not on clothing. Thank you!

ADVOCACY & CONSERVATION continued from page 3

may be charged to the EPF, if the governor's proposals are adoped. This includes some \$15 million a year for facilities rehabilitation and improvements in Forest Preserve and Department of Environmental Conservation lands. The governor has also proposed to take \$100 million in unspent EPF funds and accumulated interest for general spending purposes.

Says TC and ADK counsel Neil Woodworth of the proposals: "The \$100 million sweep is not a good thing, but at least it does not subtract from the customary statutory annual appropriation of \$125 million. It is my hope that concerns over this, while very valid, will not prevent an agreement between the legislature and the governor. Otherwise, New York will go without EPF funding for another disastrous year. It is time to approve the \$250 million for EPF projects through April 1, 2003, and get on with protecting New York's environment."

Proposed Loan Fund May Help NY Land Purchases

The last \$212.4 million from New York State's 1996 Clean Water/Clean Air Bond Act will likely be spent in 2002/03, if proposals by Governor Pataki are adopted. The total amount for environmental projects proposed by the governor for all environmental projects in the next fiscal year is \$1.4 billion, about \$100 million over last year's total.

With no bond act money remaining for land acquisition, the amount proposed for land acquisition—to be taken solely from the Environmental Protection Fund (EPF) plus \$2.5 million in federal Forest Legacy funds-is \$66 million for Forest Preserve and state park projects through March 2003, and another \$12 million for farmland preservation. The Trail Conference and ADK will lobby to get this number increased, but, realistically, the state may be hard pressed to get more than this sum between now and April, 2003.

To make these dollars go farther, the governor has proposed to allow loans from the Clean Water State Revolving Fund (CWSRF) to not-for-profit organizations, including ADK and the Trail Conference, to fund land acquisition projects that pro-

tect water quality. Not-for-profit organizations could obtain low-interest, longterm loans through the CWSRF for eligible projects that preserve open space. Loan costs could be reimbursed by the state when the state acquires the park or open space property in future years.

Bottom line in New York: the state is out of money for buying land. The Trail Conference and its allies will work to persuade the legislature to pass the 2002-2003 state budget with a fully funded EPF by summer in order to ensure that land acquisition opportunities are not lost because of lack of funding.

NJ Watershed Lands Preserved

The State of New Jersey has agreed to spend nearly \$10 million for the development rights to 9,284 acres of Highlands watershed lands owned by the City of Newark. The land is spread across Passaic, Sussex, and Morris Counties and is the source of drinking water for more than 2 million state residents. Combined with another 8,817 acres similarly preserved in the 1990s, protected land in the watershed now totals more than 18,000 acres.

Hudson River Site Protected

Ninety-three acres on the Hudson River in Garrison have been saved from development as the result of a purchase by the Open Space Institute. OPI has agreed to pay \$7.4 million to the Capuchin Friary, whose members had been considering selling the land to a developer. The parcel, known as Glenclyffe, is across from West Point and adjoins Arden Point State Park to the north. The future of the site continues to be under study.

Alpine Adventure Trails **TOURS**

25th year in the Swiss Alps

Optional length day hiking. Two guides per tour allow you to choose a moderate or more strenuous hike each day. 2-week, 10-day and www. swisshiking.com 1-week trips available.

Please call for a free color brochure

Toll Free 1-888-478-4004

Alpine Adventure Trails Tours, Inc. 7495 Lower Thomaston Road Macon, GA 31220

Where there's a Will, there's a Trail

When we build them, you hike them. We've been building and protecting trails for at least four generations of hikers since 1920. That's 1,500 miles in New York and New Jersey to date. Help us keep building for the next generation by naming the New York-New Jersey Trail Conference in your will. A bequest makes a wonderful gift, and it lasts beyond one lifetime.

For confidential information and legal language, contact the Trail Conference at 201-512-9348, or by email: info@nynjtc.org.

FAVORITE (**) HIKES



In High Point State Park

The Trail Less Traveled Wild New Jersey

By Shawn Viggiano

Resource: Trail Map 18 in the TC's Kittatinny Trails map set

This nine-mile hike in High Point State Park takes you to one of the wildest areas in extreme northwest New Jersey. You traverse a ridge with expansive views of the Pocono Mountains, Wallkill River valley, Wawayanda Mountain, High Point Monument, and the Kittatinny ridge. You also hike in a valley along a pristine natural lake, crystal clear streams, and through dense forest.

The hike starts at the Appalachian Trail

parking lot off of Route 23 in High Point State Park. Next to the park office, walk past the bulletin board and turn left onto the white-blazed Appalachian Trail and head south. (Caution: sections of the Appalachian Trail are very rocky.) At .1 mile from the trailhead, you pass the red-blazed Iris Trail on your left. (The Iris Trail connects with the AT three times. The return loop of this hike will be on the Iris Trail.) Continue south on the AT.

At .9 miles you come to a junction with the Blue Dot Trail on your right. A short detour of .1 mile onto the Blue Dot Trail brings you to an exposed ledge and the first of the viewpoints. To the west are Sawmill Lake and High Point State Park. Beyond the lake you get a glimpse of the Delaware River Valley and the Pocono Mountains of Pennsylvania. Looking south, you see the Kittatinny Ridge all the way to Stokes State Forest and the Delaware Water Gap National Recreational Area. Notice how wild the area is; not a road or house in site!

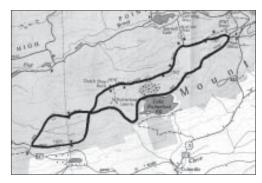
Retrace your steps back to the Appalachian Trail; turn right and continue heading south; you descend into a valley, then ascend steeply up to a nice ledge and another ridge. At 2.4 miles (not counting the Blue Dot detour) you get your first view of Lake Rutherford, the Wallkill River valley, with its rolling farms, Wawayanda Mountain, and the New Jersey Highlands. At 2.6 miles a blue-blazed side trail connects with the AT on your left; it leads .4 mile to the Rutherford Shelter. Continue south on the Appalachian Trail. At 3.4 miles you pass a second intersection with the red-blazed Iris Trail. Continue south on the white-blazed AT. The next .8 mile extends through a wet valley, then back

onto the main ridge, where you go through a pitch pine forest. At 4.2 miles you come to a clearing from which there are nice views to the east. At 4.6 miles the red-blazed Iris Trail connects with the AT for the third and final time. At this intersection, turn right onto the red-blazed Iris Trail.

The next 2.4 miles take you through a beautiful valley between the main ridges. You pass remnants of what were at one time farm fields. Notice the crystal clear streams. You intersect with the whiteblazed Appalachian Trail; be sure to stay on the red blazed Iris Trail. At 7.0 miles you come to an overlook of one of the most pristine natural lakes in New Jersey, Lake Rutherford (it is a water supply for the town of Sussex). Continue north on the Iris Trail. The next two miles take you through some dense forest and unusual rock outcroppings. At 9.0 miles you come to the Appalachian Trail and the end of the Iris Trail. Turn right onto the Appalachian Trail and take it .1 mile back to the

This trail is worth the journey. Not too many people know about its existence. Discover the serenity and beauty in Sussex County.

Shawn Viggiano is the Trail Conference Overseer for the AT in the Mid-south section in New Jersey.



Treasures of the Highlands...

The New York-New Jersey Trail Conference, Highlands Coalition, Adirondack Mountain Club, Appalachian Mountain Club, Sierra Club, and Weis Wyanokie Wanderers are jointly sponsoring a hike series that will showcase the beauties and development threats to "Critical Treasures of the Highlands" in New York and New Jersey. All are welcome. Additional hikes are scheduled for May 19 and June 15; look for details online or in the next issue of *Trail Walker*. (For more information

about the Highlands, visit www.highlandscoalition.org, or call 609-818-0400.) NYNJTC is a founding member of the Highlands Coalition.

Sunday, March 17 Extreme Threat Wyanokies Hike

5-6 miles, moderate pace Leader: Rob Lehmann (rob@hikeleader.com); guide: Don Weise (donweise@hotmail.com)

This circuit tour will include two of the

Highlands most famous long-distance trails. Enjoy incredible views of Monksville Reservoir, Sterling Forest, the Wyanokies, and Ramapo Mountains as we tour endangered trail land, proposed to become a motorized recreation center in the near future. Meet at 9:00 am at NJ Audubon's Weis Ecology Center, 150 Snake Den Rd., Ringwood, NJ, for a short, pre-hike talk and slide presentation and then a short drive to the trailhead near Long Pond Ironworks. Along the hike we will learn of ongoing efforts to protect these and other critical treasures of the Highlands region. Some steep climbs. Hike held rain, snow, or shine.

Directions: Take Rt. 287 North to exit 55 (Wanaque-Pompton Lakes). Turn right at the end of the exit ramp onto Ringwood Ave. or Rt. 511 North. After approximately 4 miles, turn left onto Westbrook Rd. This is the first left after the Skyline Family Diner on your right. Westbrook Rd. forks; bear to the left. After the fork, take the second left turn onto Snake Den Rd. Snake Den Rd. snake Den Rd. sloop Center sign and outer parking lot about 1/3 mile from this fork. No need to register. Email leaders with questions.

Sunday, April 21 Pequannock Watershed

5 miles, moderate

Leader: Rob Lehmann (rob@hikeleader.com); guide: Tom Gilbert (tgilbert@igc.org)

Join leaders of the Highlands Coalition on a moderately paced hike and tour of the magnificent Newark watershed, including majestic views from atop a firetower. Along the way you will learn of ongoing efforts to protect the watershed and other critical treasures of the Highlands region.

Meeting place: NY-NJTC headquarters on Ramapo Valley Road (Route 202) in Mahwah, NJ, at 9:30am or at the trailhead at 10:30am. Directions to the NY-NJTC: Just south of the intersection of I-287 and Rt. 17 on Rt. 202, 100 yards east of Rt. 17. Directions to trailhead: Take I-80 to I-287 North to NJ 23 North. Turn right at Union Valley Rd. In 3.3 miles, turn right on Gould Rd. The pull-off is 0.3 mile on the left (north) side. NJ Transit Bus Route #1.97 stops near the trailhead; check with NJ Transit for exact schedule and stops. Rain cancels. No need to register. Email leaders with questions.



APPLETREE INN and EFFICIENCIES

Routes 28 & 42, Shandaken, NY 12480

In the <u>heart</u> of the CATSKILL FOREST PRESERVE

30 miles west of Exit 19, NYS Thruway, Northern Ulster County TV, AC, & Refrigerator in every room - No Children, No Pets

For information or reservations, call

(845) 688-7130

e-mail: catskill-hiker@mybizz.com

OPEN YEAR ROUND

....a Hike Series for Activists



continued from page 12

Meet: 10 am at entrance to Ft. Tryon Park IA train to 190th St., elevator up to Ft. Washington Ave. and park entrancel. Brisk 6 miles from upper Manhattan to Fieldston and Riverdale in the Bronx. Lunch at Wave Hill. Non-members \$3.

NYHC. Doodletown. Leader: Olga Vassina, 718-996-0320. Meet: Bear Mountain Inn Itake 8:45 Shortline bus from Port Authority). Strenuous but very enjoyable 8-mille hike with 800 ft. of elevation. Hike to a ghost town abandoned about 1960, visit a cemetery, a reservoir, and an old anole orchard. Good hikino boots are a must.

RVW. Poets' Walk. Easy walk: 3 miles. Meet: Sawyer Savings Bank parking lot, 87 Market Street, Saugerties, 10 am. Inclement weather date: following Saturday. For more information call: 845-246-6459.

SUNDAY, MARCH 24

UCHC. Watchung Reservation. Leader: Joan Lepselter, 908-273-4188. Meet: 10 am at the Trailside Nature and Science Center parking lot on Coles Ave. at New Providence Rd. Brisk ramble of 4-5 miles. Steady vain cancels

WWW/WEC. Hotcakes & Scrambles Hike. Leader: Don Weise; call 97:385-2160 frainfo. Meet: 9:30 at Weis Ecology Center, Ringwood, NJ. Very strenuous 7 + miles; scramble up the old, steeper Rt.s of Norvin Green Forest. Challenging loop ends with optional pancake/maple syrup brunch (extra \$1,85 donation NJ. Audubon members; \$8 non-members.

CAHC. Princeton Ramble. Leaders: Dorothy and Dan Dombroski, 609-585-6674. Meet: Call Bob Ward, 718-471-7036, after 8 pm for train schedule and to let us know how many to meet at the station. Palm Sunday stroll in Princeton area (town, college or woods); hopefully we'll see early signs of sonino.

THURSDAY, MARCH 28

FVTW. Bald Mountain and Timp. Leader: Arnie Seymour-Jones, 201-768-3864. Meet: 10 am at Bear Mountain Inn. 7-10 miles including a steep climb to Bald Mt., Cornell Mine, and a great view. Another view on the Timp, then return on easier trails.

SATURDAY MARCH 30

UCHC. South Mountain Reservation. Leader: Cliff Harvey, 973-228-8847. Meet: 10 am in Locust Grove parking lot, Glen Ave. at Lackawanna PL, across from Millburn RR station. Moderate ramble of 4-5 miles. Steady rain cancels.

WTW. Patriot's Path, Lewis Morris County Park. Leader: Ernest Wagner, 973-694-3194. Meet: Call leader. Moderate hike of 8 miles (may do 4 miles and shuttle). Sunrise Lake to Mendham at Mountain Rd. Poor weather may cancel.

SW. Cranberry Lake. Leader: Mayer Weisen, 516-671-2095. Meet: 9:30 am at Grand Central for Valhalla train. 7 easy miles in the woods. MOS. Sterling Ridge and the Iron Works. Leader: Lanny Wexler, 516-938-5721, call 7:30-10 pm. Meet: Call leader to register by 3/28. Moderately stenuous 8-9 mile hike on soenic Sterling Ridge Trail. Leaf-less trees should provide good view of Greenwood Lake. 360 degree view of Sterling Forest from the firetower. Visit historic Long Pond Iron Works near end of hike. Bring 2 quarts of water. Carpooling and public transportation available; short car shuttle required. Rain/snow cancels. Non-members \$10.

SUNDAY, MARCH 31

GAHC. Bear Mountain Park, NY. Leader: Brian Kassenbrock, 718-748-0624. Meet: 10 am at Bear Mt. Inn. Difficult, average and easy hikes available; all with beautiful views of the Hudson River.

SW. Jamaica Bay in Winter. Leader: Walt & Leslie Wright, 718-398-3561. Mest: 10:30 amat Broad Channel Station on A train Rodcaway branch; 55-minute ride from W. 4th station in lower Manhattanl. Walk to refuge and meander, enjoying winter sea and brids. Will explore the marsh path east of Cross Bay Blvd.; split off at any time and walk north to Howard's Beach or south to Rodcaway. Bring binoculars. Non-members \$3.

NYHC. Easter Parade at Bear Mountain. Leader: Bob Ward, 718-471-7036. Meet: Call leader before March 24; call after 8 pm. Easy 6-mile hike with some ups and downs. We'll have our own private parade along the nature trail and visit some historic ruins; we'll end with a ride on the carousel.

APRIL

TUESDAY, APRIL 2

FVTW. Wyanokie Circular, Ringwood. Leader: Mary Dell Morrison, 908-684-1173. Meet: 10 am at Weis Ecology Center. This 6-7 mile hike may include Chickahokie Falls, Otter Hole, and other points of interest

THURSDAY, APRIL 4

ADK-NJ. Thursday Hikes, 5-6 miles. Contact Phyllis: 201-358-9252 or Betty: 201-967-2937. Every Thursday.

SATURDAY, APRIL 6

SW. Jersey Shore on the Hudson. Leader: Minor Bishop, 212-686-5095. Meet: 9:30 am at restaurant opposite PATH terminal, Hoboken. Varied 13-mile walk along the rapidly changing NJ side of the Hudson, from Hoboken to GW Bridge. See exotic birds & boats. Stop for lunch in a diner. Non-members \$3.

NYHC. Liberty State Park. Leader: Salvatore Varbero, 718-420-9569; call 9:10 pm. Meet: 10 arm at NW corner of 34th St. and Broadway (in front of Macy's). Easy hike of about 5 miles. Take the PATH to Liberty State Park and hike along the Jersey shore, enjoying views of Statue of Liberty and Ellis Island.

SUNDAY, APRIL 7

UCHC. Lewis Morris Park. Leaders: Lynn Gale, 973-763-7230 and Louise White, 973-7464 319. Meet: 10 am at Lewis Morris Park, Sunrise Lake, upper parking lot. Come out for a moderate hike and a chance to see willfilmwers.

CAHC. Double Bridge Walk. Leaders: Marty and Judy Mahler, 718-338-7929. Meet: Call leaders. Cross the Williamsburg Bridge, south to Roosevelt Park and then back to Brooklyn on the Manhattan Bridge; optional meal at Junior's.

SW. Riverside Dr. Park Walking Tour. Leader: David & Valerie Leiman. Call Ben Bean, 212-874-5210, at NY Society for Ethical Culture for more details. Meer 1:30 pm at 72nd St. in front of the Eleanor Roosevelt statue in Riverside Park. Walk and talk from 72nd St. to 122nd St. in NYC; 2-mile moderate walk. Non-members \$3.

NYHC. Breakneck Ridge to North Beacon and Over... Leader: Gerard Johnson. Meet: At Grand Central Station, upper level info booth, to take 7-40 Huston Line train to Teschaneck. Strenous hike of 10-12 miles. Climb Breakneck Ridge to the tower, lunch at the reservoir. Then climb over Fishkill Ridge and Lambs Mt. and finally return to take train back from Beacon. Bring at least two quarts of water and lunch; wear good filiking boots. Rain cancels.

SCS. Eagle Rock Reservation, West Orange, NJ. Leader: Ron Pate 973-364-7573, ext. 2. Combined hike/clean-up. Meet before 10am at the Highlawn Pavilion parking lot off Eagle Rock Ave. in West Orange. Take Rt. 280 to Prospect Ave (Exit 8B) North, right turn onto Eagle Rock Ave, left turn into reservation. A \$3 fee will be charged to non-members and all participants must sign a liability waiver. Rain cancels.

GAHC. Seven Hills Trail, Harriman State Park, Sloatsburg, NY. B,C hikes. Leader: Mathias Wuethrich 908-253-9042. Meet: Park ing lot of Sloatsburg Railroad Station, 9:30 am. 50 miles from NYC.

MONDAY, APRIL 8

AFW. Along the Hudson, Alpine, NJ. For information and meeting place call AFW: 973-644-3592. Easy hike from 10:30 am-2:30 pm. Women only club, membership required or day fee.

TUESDAY, APRIL 9

FVTW. Ramapo Mountain State Forest. Leader: Amie Seymour-Jones, 201-768-3864. Meet: 10 am at upper parking lot. This 6-7 mile tour of Ramapo Lake and the surrounding Ramapo Mountains will include the old castle.

SATURDAY, APRIL 13

 $\textbf{UCHC. Watchung Reservation.} \ Leader: Ellie \ King, 908-233-8411.$

Meet: 10 am at the Trailside Nature and Science Center parking lot on Coles Ave. at New Providence Rd. A steady brisk pace for 5 to 6 miles.

CAHC. Canal Walk. Leaders: Dorothy and Dan Dombroski, 609-585-6674. Meet: Call Bobt Ward at least four days before welk, 718-471-7036, after 8 pm for train schedule or car ride information. Delaware Paritan Canal, New Brunswick south to Bound Brook. 5 miles of flat, scenic walking (canal parallels the Raritan River). Towapath may be muddy.

SW. Sterling Ridge. Leader: Nick DiNapoli, 718-641-8378. Meet: Call Beader. Hilly hike from NY to NJ on the 11-mile long Sterling Ridge trait; enjoy views of Greenwood and Sterling Lakes. Lunch at fire tower; end with a visit to Long Pond Iron Works. Non-members \$3.

SW. South Brooklyn Amble. Leader: Devra Zetlan, 212-662-8922. Meet: 1 pm at Brooklyn Borough Hall, grand staircase. Springtime stroll through Brooklyn Heights (promenade views), Cobble Hill, and Carroll Gardens. Possible early dinner at Middle Eastern restaurant. 3-mile easy walk.

NYHC. Greystone to Irvington. Leader: Ray Krant, 718-435-4994.
Meet: 10 am at Grand Central Terminal, upper level info booth. Moderate, generally flat 8-mile hike along Old Croton Aqueduct, Lenoir Preserve. Draper Park. finishing up back on the Aqueduct.

RVW. Huntersfield Mt. (3423'). Moderate hike: 7.5 miles, 6 hours. Meet: Sawyer Sawings Bank parking lot, 87 Market Street, Saugerties, 8:00. Inclement weather date-following Saturday. For more information pall: 845-246-4145.

SUNDAY APRII 14

UCHC. South Mountain Reservation. Leader: Naomi Shapiro, 973-762-1832 (call before 9 pm). Meet: 10 am in Locust Grove parking lot, Glen Ave. at Lackawanna PL., across from Millburn RR station. A brisk 5-mile ramble with steep "up" at the beginning. Steady rain cancels.

WWW/WEC. Stokes Forest & Sunrise Mountain. Leader: Don Weise; call 973-835-2160 for info. Meet: 9:30 at Weis Ecology Center, Ringwood, N.J. Strenuous 8 miles. Scenic ridgeline and deep woods highword with classic views of Culver Lake, High Point, and the heart of Stokes. Visit a fire tower and natural lake. \$5 donation N.J Audubon members; \$8 non-members.

SW. Kingston to Princeton along Raritan Canal. Leader: Dorothy Lourdow, 212-885 6443. Meet 6:30 am at Port Authority bus terminal, south building, for 9 am Suburban Lines (Coach USA) bus to Kingston, NJ; drivers call leader. Explore Revolutionary War battlefield and Princeton Woods (may be muddy). Rain cancels. Non-members \$3.

NYHC. Staten Island White Trail. Leader: Mike Puder, 718-743-090, Meet: S. I. Ferry terminal, Manhaten side; call leader anytime week of hike for recorded message with meeting time. Moderate 8mile hike. After the boat ride, we'll take a bus to Willowbrook Park.

THURSDAY, APRIL 18

FVTW. Long Path, Long Clove to Mt. Ny. Leader. Jim and Carolyn Canfield, 973-728-9774. Meet: 9:30 am in the diner parking lot on Rt. 202 wheel of the Palisades Interstate Parkway Exit 13 for shuttle. 7 miles. Ascend High Tor, which offers a 360-degree view up and down the Hudson Valley; about 1 mile road walking.

SATURDAY, APRIL 20

UCHC. Pyramid Mountain. Leader: Bob Newton, 973-831-9343. Meet: 10 am at Pyramid Mountain Visitor Center parking lot. We will see one of the world's wonders, Tripod Rook. This casual hike is a very rewarding experience.

CAHC: Meadowlands Eco Walk. Leaders: Dorothy and Dan Dombroski, 609-585-6674. Meet: Call Bob Ward, 718-471-7036, after 8 pm for travel information. Visit the N.J Meadowlands at DeKorte State Park and the Trash Museum. 1.5 mile walk and visit to Environmental Center to learn about this wetlands, which is a haven for migratory birds and the Great Egret, which nests here.

SW. Two Bridges, "Noon & Evening. Leader: Matt Raship, 516-466-8673. Meet: 4 pm at "Cube" on Astor Place, St. Mark's Place and Bowery IN, R to 8th St. or #6 to Astor Place). Walk to Brooklyn over repened Manhattan Bridge pedestrian path. Visit Fulton Ferry Park and Brooklyn Promenade for spectacular view of sunset over Manhattan. Return over Brooklyn Bridge. May eat on Montague St. 5-6 miles at a

moderate pace. Non-members \$3.

SUNDAY, APRIL 21

HC. Pequannock Watershed. Join leaders of the Highlands Coaltion on a 5-mile hike of the magnificent Newark Watershed. Leaders: Rob Lehmann (rob@hikeleader.com); guide Tom Gilbert (tailbert@igc.ora). See additional details on page 10.

UCHC. South Mountain Reservation. Leader: Lee Fanger, 973-376-3160. Meet: 10 am at the Tulip Springs parking lot, Brookside Ave., Millburn. Ramble at brisk pace through pine forest to Hernlock Falls and hound

SCS. South Mountain Reservation, NJ. Leader: Ron Pate 973-384-7573, ext. 2. Combined hike/clear-up for Earth Day. Meet before 10am at the Tulip Springs parking area. Take Rt. 280 to Pleasant Valley Way, go south 3 miles into reservation, turn left into the Tulip Springs parking area. A \$3 fee will be charged to non-members and all participants must sign a liability waiver. Rain cancels.

GAHC. Mt. Peter/Greenwood Lake, NY. A,B,C Hikes. Leader: Brian Kassenbrook 718-748-0524. Meet: Parking lot at mountain pass of Rt. 17A, approximately 1 mile north of junction of Rt. 17A & Rt. 210 in Greenwood Lake, 10:00. 50 miles from NYC

FRIDAY, APRIL 26

RVW. Trail Maintenance (plus optional hike of Thomas Cole Mt.) Starting from Barnum Rd. Meet: Sawyer Savings Bank parking lot, 87 Market St., Saugerties, 9:00. Call 845-246-8616 for more information.

SATURDAY, APRIL 27

NYHC. Ferguson's Lake and Tarrytown Reservoirs. Leader: Ray Krant, 718 435-4994. Meet: 10 am at Grand Central terminal, upper level info booth. Moderate 8-mile hike through Rockefeller Preserve and nast the Tarrytown reservoirs.

CAHC. Brooklyn Botanic Garden. Leader: Harvey Fishman, 718-258-7276. Meet: Call leader. We should be treated to spring flowering bulbs at the lily pool; illacs and cherry trees may be in bloom. 2-3 miles.

SW. North Side Williamsburg-Greenpoint Loop. Leader: Devra Zetlan, 212-662-8922. Meet: 11 am outside Bedford Ave. station (Llinel in Williamsburg, 1804)vn. Begin in artsy North Side and proceed to ethnic Greenpoint, where we'll have lunch in Polish restaurant. 3 mile, slow paced walk. Non-members \$3.

UTC. Silver and Clove Lakes Parks. Leader: Sal Varbero. Call 718-420-9569 between 8 and 10 pm for details.

SUNDAY, APRIL 28

UCHC. South Mountain Reservation. Leader: Mimi Solomon, 973-763-8449. Meet: 10 am in Locust Grove parking lot, Glen Ave. at Lackawanna PL, across from Millburn RR station. We will combine a brisk ramble along the white, yellow and blue trails.

MOS. Trail Maintenance in Sterling Forest. Leader: Lanny Wexler, 516-938-5721. Meet: Call leader to register by 4/20. We will give something back to the trail system by timming bushes, clearing brush, and painting markers along the Allis Trail. Trail work followed by hike to waterfall or ssenic viewpoint. All volunteers will enjoy aprés hike pizza and beverages to be provided by the club (no non-member fee).

AFW. Sunfish Pond, NJ. For information and meeting place call AFW 973-644-3592. Strenuous hike from 10am-4pm. Women only club, membership required or day fee.

Ramsey Outdoor

is your source for

quality products from:

10% discount to NY & NJ Trail Conference

Come in and compare our excellent service &

RAMSEY OUTDOOR

Rt. 17 N. Paramus 201-261-5000

Rt. 17 S. Ramsey 201-327-8141


Rt. 46 Ledgewood 973-584-7799

www.ramseyoutdoor.com

competitive pricing!

members with proof of membership.

Eureka





The activities listed are sponsored by member clubs of the NY-NJ Trail Conference. All hikers are welcome subject to club regulations and rules of the trail. You are responsible for your own safety. Wear hiking boots or strong, low-heeled shoes. Bring food, water, rain gear, first aid kit and flashlight in a backpack. Leaders have the right and responsibility to refuse anyone whom they believe cannot complete the hike or is not adequately equipped. Easy, moderate, or strenuous hikes are relative terms; call leader if in doubt.

More than 80 clubs belong to the Trail Conference, and many of our affiliate groups sponsor hikes not listed in the Hikers' Almanac. For a descriptive list of Conference clubs, consult our Web site or send an SASE with your request to NY-NJ Trail Conference

Club Codes

Only those clubs with hikes offered in this issue are listed below. Please call numbers listed to confirm.

ADK-MH	Adirondack Mountain Club, Mid-Hudson Chapter	MOS	Mosaic Jewish Outdoor Mountain Club
ADK-R	Adirondack Mountain Club, Ramapo Chapter	NYHC	New York Hiking Club
AFW	Adventures for Women	RVP	Rip Van Winkle Hiking Club
CAHC	College Alumni Hiking Club	SCS	Sierra Club Singles
GAHC	German-American Hiking Club	SW	Shorewalkers
HC	Highland Coalition	UCHC	Union County Hiking Club
IHC	Interstate Hiking Club	UTC	Urban Trail Club
LPNHC	Long Path North Hiking Club	WTW	Woodland Trail Walkers
MCPS	Monmouth County Park System	WWW	Weis Wyanokie Wanderers

Clubs wishing to have hikes listed in Hikers' Almanac should send their schedules to tw@nynjtc.org or to the Trail Conference office. The deadline for the May/June issue is March 25, 2002

MARCH

MONDAY, MARCH 4

FVTW. Eagle Rock Reservation, West Orange. Leader: Bob Lipman. Meet: 10 am; call Cherryll Short, 973-299-0212, for meeting place, 3-mile, level hike in Cecil's playground.

THURSDAY, MARCH 7

FVTW. Bockberg Escalator Reprise. Leaders: Dave and Naomi Sutter, 973-778-0992. Meet: 10 am at Rt. 9W parking area opposite old road to Jones Point, 7-10 miles, Again, sip from Stalter's Spring and ascend the forgotten Escalator. Bushwacking; no beginners.

ADK-NJ. Thursday Hikes, 5-6 miles. Contact Phyllis: 201-358-9252 or Betty: 201-967-2937. Every Thursday

SATURDAY, MARCH 9

WTW. Turkey Mountain, Leader: Gwen Healey, 973-492-4855. Meet: Call leader. Hike from Pyramid Mountain Visitor Center to Turkey Mountain, including the waterfalls. Adverse weather could cancel.

NYHC. Pyramid Mountain. Leader: Lester Lica, 718-386-6216 (call after 9:30 pm, early in the week if you need a ride). Meet: 10 am at narking lot on Rt 511 south near Taylortown Reservoir: call leader if you

Save Money! Renew Now!

Did you know? Membership Dues Have Increased. Current Members Can Save Money by Renewing Now For a Limited Time Only.

From this moment through March 31, 2002, current members can renew their membership for as long as they want at 2001 prices. (A price increase for individual memberships was approved by voting members at the Conference's Annual Meeting in October.)

Regardless of when your Trail Conference membership is set to expire, NOW is the best time to renew it. You'll be able to take advantage of special member-only discounted prices, and you'll be helping the Trail Conference at an important time, when open space and trail protection most need our attention and energy.

Act now. You'll be helping yourself and strengthening the Trail Conference

ts efforts to protect and extend a	ccess to unspoiled	nature.				
MEMBERSHIP LEVEL	2001 Dues*	2002 Dues				
Senior/Student Individual	\$15	\$18				
Senior/Student Joint	\$20	\$24				
Individual	\$21	\$25				
Individual Joint	\$26	\$31				
Sponsor Individual	\$45	\$50				
Sponsor Joint	\$50	\$60				
Benefactor Individual	\$95	\$100				
Benefactor Joint	\$100	\$120				
Life Individual	\$400	\$500				
Life Joint	\$600	\$750				
Name						
Address						
City	State	State Zip				
Day Phone	Evening Phone					
E-MAIL						
☐ Check or money order enclosed	☐ Visa ☐ Mastercar	d □ Amex				
Card #	Exp Date:	Exp Date:/				
Make check or money order payab and mail to: 156 Ramapo Valley R						

need a ride. Moderate 6-mile hike with some hills but spectacular views. RVW. Giant Ledge and Panther Mt. (3720) from County Rt. 47. Strenuous hike: (snowshoes and crampons necessary), 6.5 miles, 6.0 hours, Meet: Sawver Savings Bank parking lot, 87 Market St., Saugerties. 8:00. Inclement weather date: following Saturday. For more information call: 845-246-4145.

ADK-MH. Minnewaska Carriage Roads. Leader: Bill Beehler: 845-454-7832. Hike about 5 miles on the carriage roads and trails at Minnewaska. Reginners welcome (hiking boots a must). Meeting place: Park and Ride at junction of Rts. 9W and 299 in Highland, Call leader for

SUNDAY, MARCH 10

UCHC. Garrett Mountain. Leader: Mary Sive, 973-746-3986. Meet: 10 am; take Valley Rd. 2 miles north of Rt. 46 to second light. Turn left on Mountain Park Rd, to park entrance; meet at the first parking area on left. Moderate circular in this park near Paterson with splendid views. Ontional visit to Lambert Castle after hike.

IHC. High Point State Park. Leader: Neil Weiss, 973-625-0078. Meet: 9 am at Burger King/Stop n Shop, Butler, NJ; park in front near highway (will carnool to the park). Moderately strenuous circular hike using the Iris Trail and the AT. Rain, ice, or poor driving conditions cancels.

SW. Scarborough to Croton Dam. Leader: Dorothy Lourdou, 212-685-6443. Meet: 8 am at Grand Central Station to take train to Scarborough, Steady, moderate pace along Croton Aqueduct to the Croton Dam; return from Croton. Two short, but steep, ups and downs. Could be muddy; heavy precipitation or icy conditions cancel. Non-

MOS. Bear and West Mountains. Leader: Ira Haironson, 718-854-4472; no calls on Shabbat, please. Meet: Call leader to register by 3/7. Moderately paced 8-mile hike with more than 2,000 feet elevation gain. Bring your cameras for guaranteed sensational views. Challenging hike: no beginners. Public transportation available. Non-members \$10.

SCS. South Mountain Reservation, NJ. Leader: Ron Pate 973-364-7573, ext. 2. We will hike 6-7 miles at a moderate pace. Meet before 10am. Enjoy beautiful views of NYC and a 25-foot waterfall. Bring water and snacks, wear hiking boots, optional lunch to follow at a local restaurant. Rain cancels. If snow, bring cross-country skis. Rt. 280 to Pleasant Valley Way, go south 3 miles into reservation, turn left into the Tulin Springs parking area. A \$3 fee will be charged to non-members and all participants must sign a liability waiver

THURSDAY, MARCH 14

FVTW. Wondrous Wyanokies. Leaders: Al and Jane Leigh, 973-471-7528. Meet: 10 am at Weis Ecology Center. We will share 7-8 miles of delightful trail and views on this moderate circular; renew your pleasure with these hillsides.

SATURDAY, MARCH 16

UCHC. Tourne Park, Boonton. Leader: Susan Jacobs, 973-402-2555. Meet: 10 am; call leader for directions; meet at the second parking lot. Moderate hike to the top of the Tome through flowers by a stream and lake and a stop to see the boiling springs.

WTW. Explorer Hike, Mendam, NJ. Leader: Leslie Sosslau, 973-252-8122. Meet: 9:30 am at A&P shopping center on Rt. 206 in Flanders.

N.I. 4-5 miles hiking a trail that's new to us, with waterfall, iron mine. and who knows what else. Buttermilk Falls and India Brook Nature Trail. Adverse weather could cancel.

NYHC. Queens Greenbelt. Leader: Ray Krant, 718-435-4994. Meet: 11 am under clock at corner of Main St. and Roosevelt Ave. I#7 to last stop, Main St., Flushing), Moderate 7-8 miles through the Kissena Park Corridor, Cunningham Park, Alley Pond Park, and perhaps on to Oakland Lake. Easy terrain with minimum of road walking.

ADK-MH. Catskills. Difficult hushwack up Doubleton Mtn. in the Catskills, from Seager, Leader: Russ Faller, 845-297-5126. We may also visit Big Indian Mountain, depending on weather and the group's motivation. Bushwack of Doubletop is about 7.5 miles round trip. If we add Big Indian, total mileage would be about 10 miles with the last 5 miles on a good trail. Bring snowshoes, headlamp or flashlight, 2 quarts water; wear layered clothing (no cotton). Call leader to register by March 14th. UTC. Palisades to Alpine. Leader: Mike Puder. Call 718-743-0920

SUNDAY, MARCH 17

HC. Extreme Threat Wyanokies. Join leaders of the Highlands Coalition on a 5-6 mile circuit of an area proposed as a site for motorized recreation. Leaders: Rob Lehmann (rob@hikeleader.com); guide: Don Weise (donweise@hotmail.com). See additional details on page 10.

ADK-R. Up the Timp from the West. Leader: Call 201-569-0244 for information Strenuous 8-9 mile hike (see TC Man #4)

GAHC. Greenwood Lake, NJ. Leader: Mathias Wuethrich, 908-253-9042. Meet: 9:45 am at shopping center parking, just west of junction of Rts, 511 and 513, Difficult, average and easy hikes available.

CAHC. Coney Island to Verrazano Bridge and Beyond? Leaders: Marty and Judy Mahler, 718-338-7929. Meet: Call leaders. 4-5 miles along Lower New York Bay enjoying the brisk sea air; Steady, moderate aerobic pace with rest stops.

SW. Central Park Waterways. Leader: Suzanne Reid, 212-874-1067, and Ted Gabay. Meet: 12:30 pm at Central Park West and W. 86th St. 5-6 miles along pond, lake, and waterfall. Non-members \$3.

MOS. Appalachian Trail. Leader: Ira Haironson, 718-854-4472; no calls on Shabbat, please. Meet: Call leader to register by 3/14. Celebrate the start of spring with a moderately strenuous 8-10 mile hike. We'll get an early start, a good workout, and a couple of good climbs and views Rain/snow cancels. Public transportation available. Non-members \$10.

MONDAY, MARCH 18

AVW. Sunfish Pond, NJ. For information and meeting place call AFW 973-644-3592. Strenuous hike from 10am-4pm. Women only club, membership required or day fee.

TUESDAY, MARCH 19

FVTW. Turkey Mountain, Montville, Leader: Joe McLaughlin. 973-263-2799. Meet: 10 am at Pyramid Mt. Visitors Center. 6-7 interesting, not very strenuous, miles on a loop including waterfall and some

SATURDAY, MARCH 23

SW. Riverdale/Fieldston. Leader: Minor Bishop, 212-686-5095. continued on page 11

THE OFFICIAL PUBLICATION OF THE NEW YORK-NEW JERSEY TRAIL CONFERENCE

ISSN 0749-1352 March/April 2002 Volume XXIX, Number 2

Tax-deductible except for \$4.00